#### North Coast Trails Project



Kashia Coastal Reserve & Stewarts Point Ranch






Community Meeting February 23, 2019

#### Agenda

- Introduction
- Background
- **Environmental Resources**
- **Preliminary Alignment**
- Next Steps
- **Questions and Answers**



## **Project Partners**







Save The Redwoods

LEAGUE°



California State Coastal Conservancy

Sonoma County Agricultural Preservation and Open Space District

Kashia Band of Pomo Indians

Save the Redwoods League

Sonoma County Regional Parks

#### Introduction

This project will provide approximately 2 miles of new trails in two locations that form part of the 1,200 mile California Coastal Trail.

The goal is to provide safe public trail access, and to avoid or minimize impacts to the sensitive biological and cultural resources found along the coastal terrace.

This project does not provide access to the beach, which is available at Salt Point State Park and the Sea Ranch Coastal Access Trails.

#### Location



#### **Elements**

Project includes:

- 1.1 mile multi-use trail at Kashia Coastal Reserve
- 0.9 mile hiking-only trail at Stewarts Point
- Parking & Staging Areas
- Restroom (Kashia only)
- Bridges and drainage crossings
- Permitting and environmental review
- Habitat avoidance and restoration
- Cultural resource protection

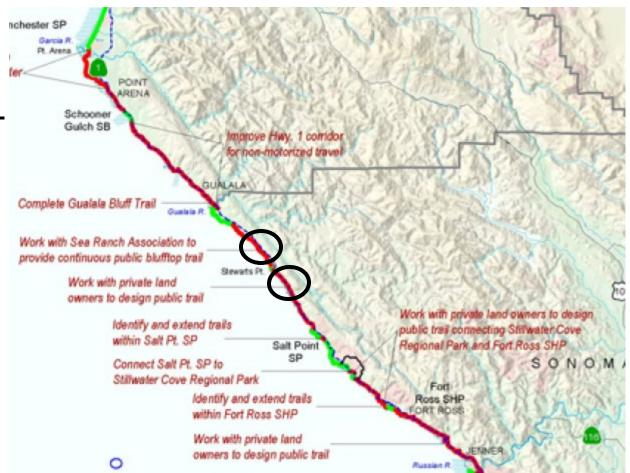
#### Background

- California Coastal Trail
- Local Coastal Plan
- Land Ownership and Easements

# California Coastal Trail

The California Coastal Trail (CCT) is an official state trail along the 1200mile California coastline.

The Kashia (multiuse) and Stewarts Point (hiking) are separate trail segments



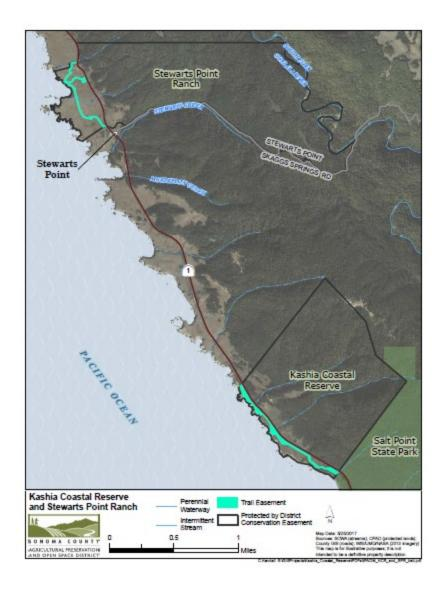
#### **CCT Goals**

- 1. Continuous trail, close to the ocean
- 2. State, local and federal cooperation
- 3. Increase public awareness of costs and benefits
- 4. Locate the trail consistent with Coastal Plan and rights of private landowners
- 5. Design the trail to protect natural environment and improve public access
- 6. Create linkages to other trail systems

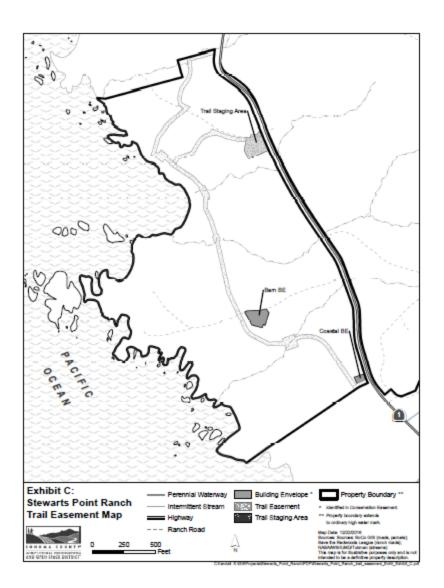
## Local Coastal Plan (LCP)

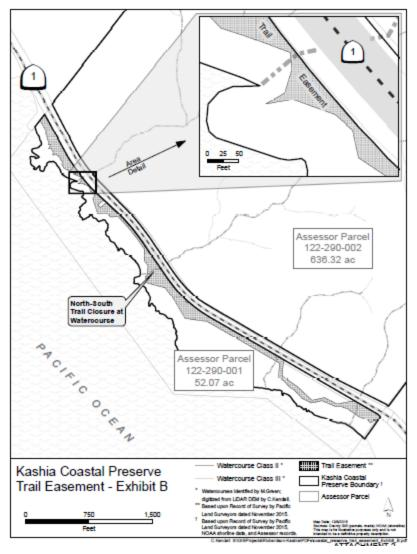
- 1. LCP is "General Plan" for the Sonoma coast
- 2. LCP provides guidance for a public access along and to the coast
- 3. Stewarts Point and Kashia Trail segments are consistent with the General Plan and LCP
- 4. Current LCP (1981/2001) has additional specific trail recommendations for this section
- 5. Preliminary LCP was released in 2015 and pending adoption.

#### **Easements**



#### **Easements**





#### **Environmental Resources**

- Biological Resources
  - Floral & Faunal studies performed in spring & summer
  - Database and resource map research completed
- Geology and Hydrology
  - Geological and hydrological surveys completed
  - Preliminary geotechnical field investigations performed for bridge structures
  - Database and resource map research completed

#### **Plants**





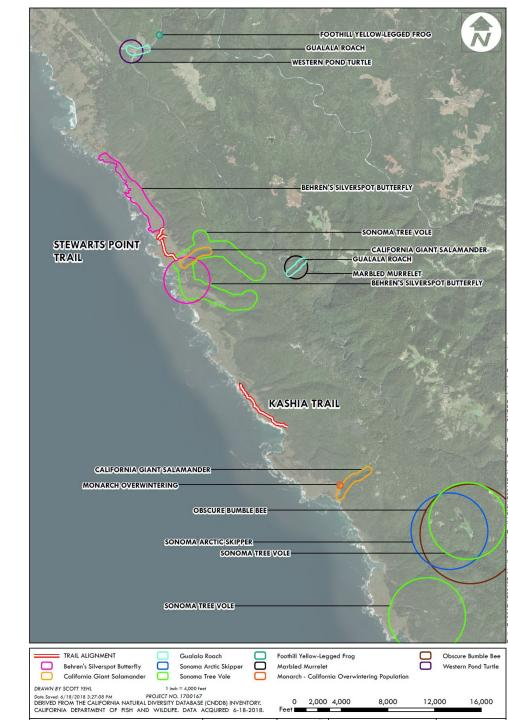


Date Sweit 6/18/2018 12:37:19 PM PROJECT NO. 1700167 DERIVED FROM THE CALIFORNIA NATURAL DIVERSITY DATABASE (CNDDB) INVENTORY. CALIFORNIA DEPARTMENT OF FISH AND WILDLIFE, DATA ACQUIRED 6-18-2018

#### Wildlife

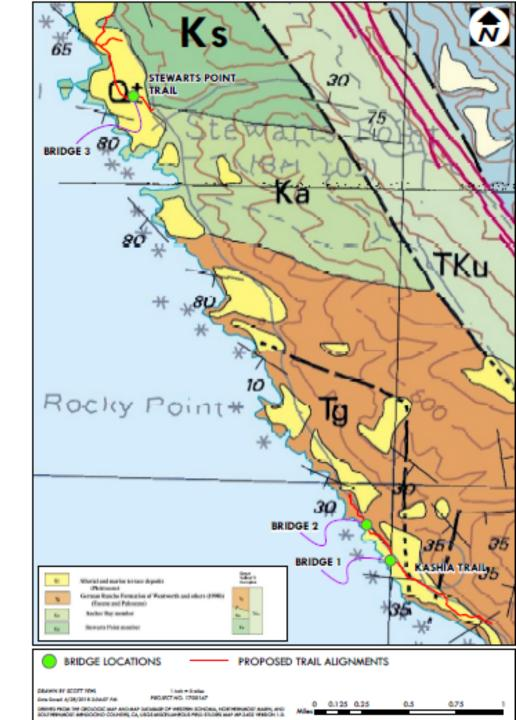






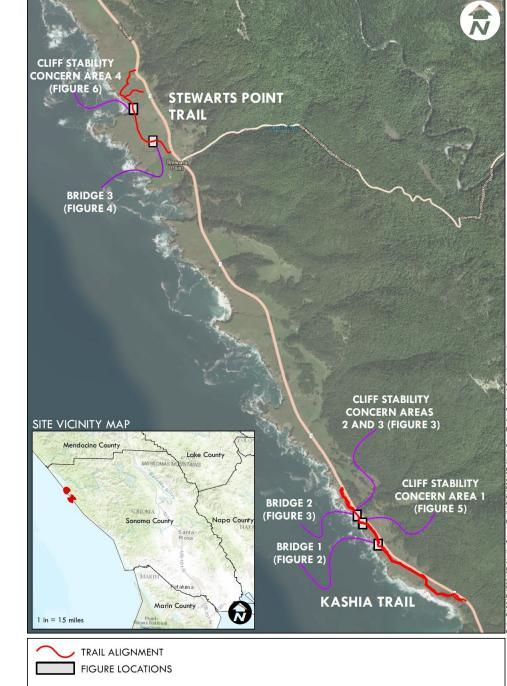
## Geology





#### **Concern Areas**

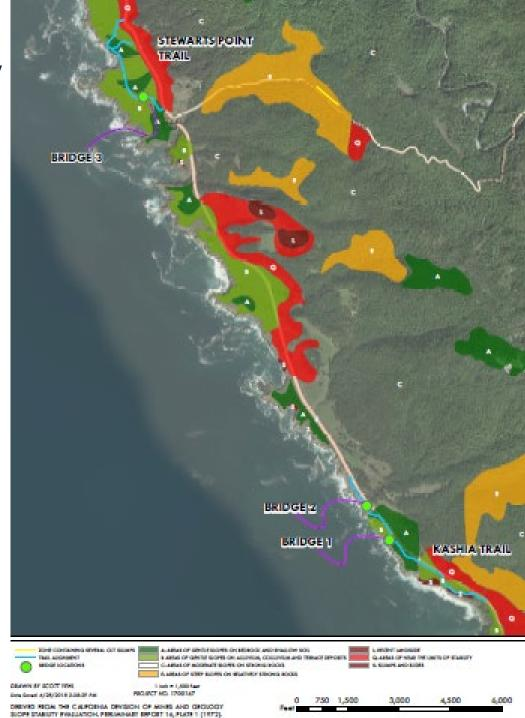




DRAWN BY SCOTT YEHL Date Saved: 8/16/2018 1:06:39 PM 1 inch = 1,500 feet PROJECT NO. 1700167 0 750 1,500 3,000 4,500 6,000

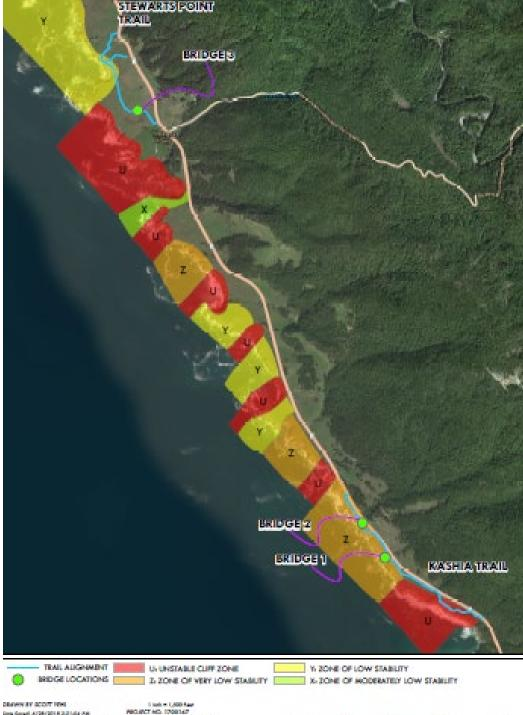
## **Slope Stability**






#### **Cliff Stability**





Gen Grand A/28/2018 2421444 (Str. DE LANS PR

#### **Seismic Risk**





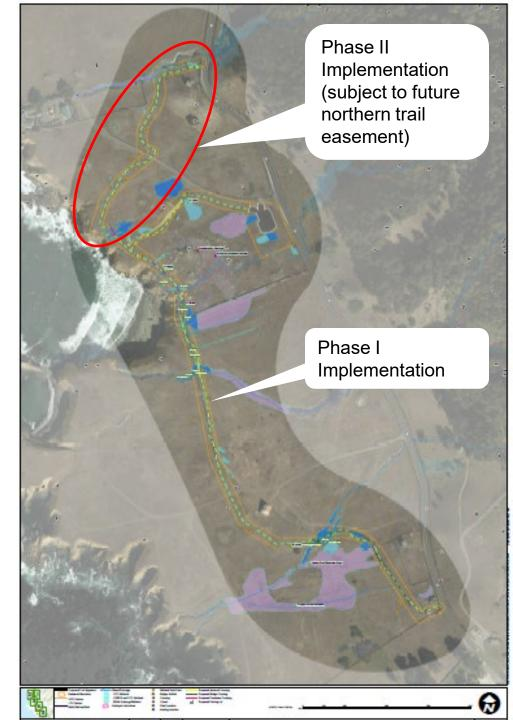
## **Existing Bridges**



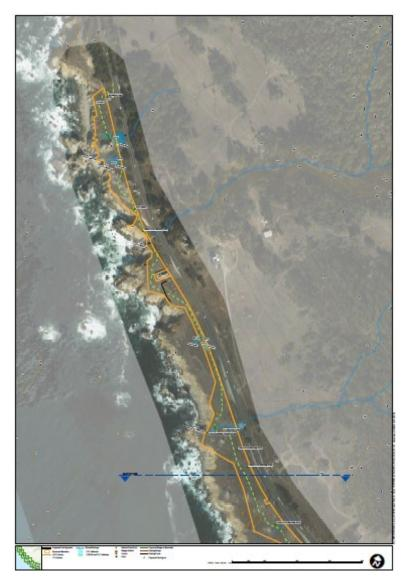


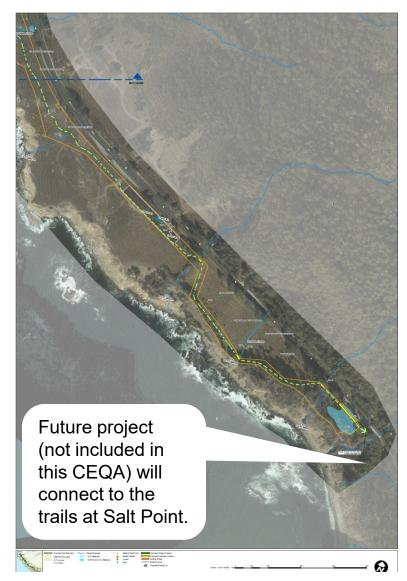


## Stewarts Point Preliminary Alignment



#### **Kashia Preliminary Alignment**







#### **Planned Improvements**

#### Kashia Coastal Reserve Trail:

Multi-Use Compacted Earth, Bridges, Drainage Crossings, Staging Area for Parking, Restroom, Picnic Sites, & Signs

#### **Stewarts Point Ranch Trail**:

Hiking Only Compacted Earth, Bridge, Drainage Crossings, Staging Area for Parking, & Signs

#### Trail



#### **Drainage Crossings**



#### **Bridges**



Wood



Aluminum



Fiberglass

#### **Staging Area**



#### Restroom (Kashia only)



## Operations

- Facilities subject to temporary closure for Kashia Band of Pomo Indians ceremonies
- No beach access
- Stewarts Point Ranch Trail is hiking only
- Stewarts Pont Ranch Trail no dogs
- Potential grazing in trail corridor

## **Next Steps**

- Incorporate public input from workshop into trail final trail facilities design
- Complete environmental process and circulate final trail and facilities plans and CEQA document for public comment
- Request Board of Supervisors adoption and approval of the project
- Acquire regulatory permits and work with Caltrans for staging areas and trail improvements.
- Secure remaining project funding and implement project.

# **Opportunities for Input**

Please provide comments via email or US mail:

Email: Mark.Cleveland@sonoma-county.org

Written Comments:

Attn: North Coast Trails Project, Mark Cleveland, Senior Park Planner Sonoma County Regional Parks Department 2300 County Center Drive, #120A Santa Rosa, CA 95403

Go to the Parks Project Website for more information:

- Current Press Releases
- Receive automatic notifications of updates, view and subscribe at: http://sonomacounty.ca.gov/Parks/Planning/Kashia-Reserve-Coastal-Trail/

http://sonomacounty.ca.gov/Parks/Planning/Stewarts-Point-Ranch-Coastal-Trail/



#### **Questions and Answers**



SONOMA COUNTY REGIONAL PARKS



#### Thank you!

