For accessibility assistance with this document, please contact the Sonoma County Department of Parks at (707) 565-2041 or through the California Relay Service (by dialing 711).

FINAL DRAFT

CEQA INITIAL STUDY/MITIGATED NEGATIVE DECLARATION

HUDEMAN SLOUGH BOAT LAUNCH IMPROVEMENT PROJECT SONOMA COUNTY, CALIFORNIA

Prepared for:

Sonoma County Regional Parks Department 2300 County Center Drive, Suite 120A Santa Rosa, California 95403

Prepared by:

LSA Associates, Inc. 157 Park Place Pt. Richmond, California 94801 510.236.6810

Project No. SOG1401



December 2017

This page intentionally left blank.

MITIGATED NEGATIVE DECLARATION

Publication Date:February 17, 2015Adoption Date:January 9, 2018State Clearinghouse:2015022061

Pursuant to Section 15071 of the State CEQA Guidelines, this summary of findings and the attached Initial Study and mitigations constitute the Mitigated Negative Declaration as proposed for or adopted by the County of Sonoma for the project described below:

Project Title:	Hudeman Slough Boat Launch Improvement Project
Project Location Address:	28020 Skaggs Island Rd, Sonoma, CA 95476 The boat launch facility is located on Hudeman Slough, a tributary of Sonoma Creek in Sonoma County, California. By land, the site is accessed from Highway 12 at Ramal Road, continuing 3.7 miles south and east to Skaggs Island Road, and then 1.4 miles south to the site. The facility is located on property owned by the California Department of Fish and Wildlife and the California Wildlife Conservation Board, but is maintained under agreement by Sonoma County Regional Parks.
Lead Agency:	Sonoma County Regional Parks Department
Decision Making Body:	Board of Supervisors
Project Applicant:	Sonoma County Regional Parks Department
Project Description:	Request to upgrade the existing boat launch facility (originally constructed in 1962 with significant repairs and renovations completed in 1987) on Hudeman Slough. The project proposes demolition and reconstruction of the existing facility, and other improvements, including: a reconstructed boat launching ramp; a reconstructed boarding dock; a new low freeboard dock for launching kayaks and other small craft; a repaved and expanded parking lot with a total of 18 parking spaces to accommodate cars (6) and cars with trailers (12); a new restroom facility with septic tanks; a camping area with five (5) tent campsites and one (1) host trailer site; and an Americans with Disabilities Act (ADA) accessible path between the campsite, parking lot, restroom facility, and the launching ramp.
Environmental Finding:	Based on the attached Initial Study, the project described above will not have a significant adverse effect on the environment, provided that the mitigation measures identified in the Initial Study are incorporated into the project.

Initial Study:

See attached.

Mitigation Measures:

Included in attached Initial Study. The project applicant agreed to implement all mitigation measures.

This report is the Initial Study required by the California Environmental Quality Act (CEQA). The report was prepared by LSA for Sonoma County Regional Parks. Information on the project was provided by the applicant. Additional information was provided by various consultants as identified in this Initial Study. Technical studies referred to in this document are available for review at Sonoma County Regional Parks.

o lha.

Steve Ehret, Park Planning Manager Sonoma County Regional Parks

11/30/17

Date

TABLE OF CONTENTS

IVE DECLARATION	I
ORMATION	
NTAL FACTORS POTENTIALLY AFFECTED	
N OF ENVIRONMENTAL IMPACTS	
AESTHETICS	
AGRICULTURAL AND FOREST RESOURCES	
AIR QUALITY	
BIOLOGICAL RESOURCES	
CULTURAL RESOURCES	
GEOLOGY AND SOILS	
GREENHOUSE GAS EMISSIONS	
HAZARDS	
HYDROLOGY AND WATER QUALITY	
LAND USE AND PLANNING	
MINERAL RESOURCES	
NOISE	
POPULATION AND HOUSING	
PUBLIC SERVICES	
RECREATION	
TRANSPORTATION/TRAFFIC. Would the project:	
UTILITIES AND SERVICE SYSTEMS	
MANDATORY FINDINGS OF SIGNIFICANCE	
S AND REFERENCES	
	NTAL FACTORS POTENTIALLY AFFECTED N OF ENVIRONMENTAL IMPACTS

APPENDICES

Appendix A: Summary Action of the Environmental Review Committee Appendix B: Mitigation Monitoring and Reporting Program Appendix C: Response to Comments

FIGURES

Figure 1: Regional Location	2
Figure 2: Project Location	
Figure 3: Parcel Boundaries	
Figure 4: Proposed Improvements	
Figure 5: Land Cover	

TABLES

Table A: Demolition Items	5
Table B. Project Items	6
Table C: Special-status Animal Species Potentially Occurring in the Vicinity of the Hudeman	
Slough Project Site, Sonoma County, California	32
Table D:Special-status Plant Species Potentially Occurring in the Vicinity of the Hudeman	
Slough Project Site, Sonoma County, California	36
Table E: Maximum Allowable Exterior Noise Exposures for Non-transportation Noise	
Sources	68

INITIAL STUDY

PROJECT INFORMATION

Project title:

Hudeman Slough Boat Launch Improvement Project

Lead agency name and address:

Sonoma County Regional Parks 2300 County Center Drive, Suite 120A Santa Rosa, California 95403

Contact person and phone number:

Mr. Scott Wilkinson Park Planner II Sonoma County Regional Parks (707) 565-2734

Project location:

The boat launch facility is located on Hudeman Slough, a tributary of Sonoma Creek in Sonoma County, California. By land, the site is accessed from Highway 12 at Ramal Road, continuing 3.7 miles south and east to Skaggs Island Road, and then 1.4 miles south to the site (Figures 1 and 2). The project site consisting of approximately 3.5 acres within a 4.71 acre parcel (Figure 3). The facility is located on property owned by the California Department of Fish and Wildlife and the California Wildlife Conservation Board, but is maintained under agreement by Sonoma County Regional Parks.

Project sponsor's name and address:

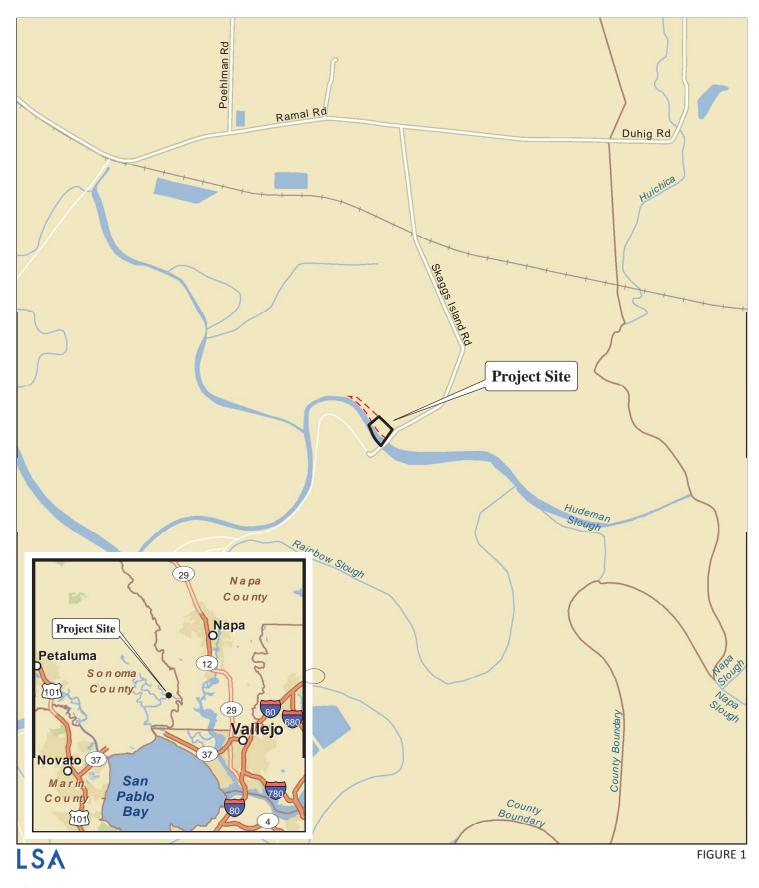
Sonoma County Regional Parks 2300 County Center Drive, Suite 120A Santa Rosa, California 95403


General plan designation:

Land Extensive Agriculture

Zoning:

Land Extensive Agriculture District, 1 dwelling unit per 100 acres (LEA B6 100Z) with Biotic Resource Overlay (BRF2)

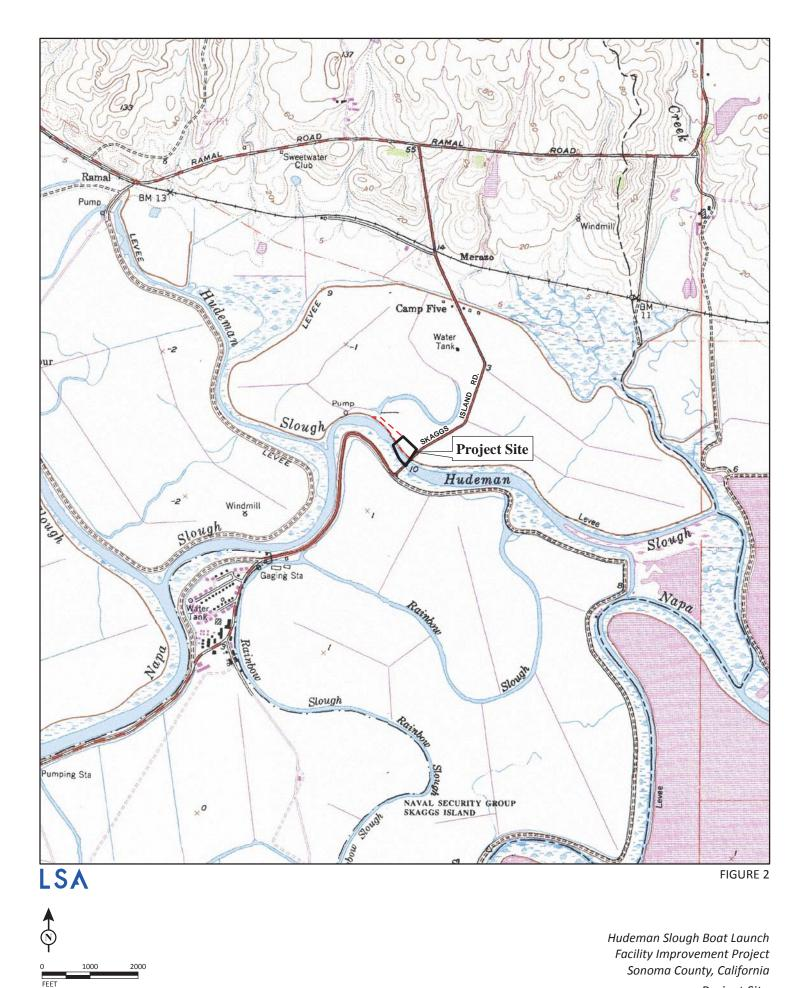




SOURCE: ESRI StreetMap North America (2012).

I:\SOG1401\GIS\Maps\Draft IS-MND\Figure 1_Regional Location.mxd (11/14/2017)

Hudeman Slough Boat Launch Facility Improvement Project Sonoma County, California Regional Location



SOURCE: USGS 7.5-minute Topo Quads - Cuttings Wharf, Calif. (1981) and Sears Point, Calif. (1968).

I:\SOG1401\GIS\Maps\Draft IS-MND\Figure 2_Project Site.mxd (11/14/2017)





FEET

Hudeman Slough Boat Launch Facility Improvement Project Sonoma County, California Parcel Boundaries

SOURCE: Sonoma County (2017); USGS Orthoimagery (04/2011).

I:\SOG1401\GIS\Maps\Draft IS-MND\Figure 3_Parcel Boundaries.mxd (11/29/2017)

Description of Project

Sonoma County Regional Parks (SCRP) proposes to upgrade the existing 55-year old boat launch facility on Hudeman Slough. The project proposes demolition and reconstruction of the existing facility, and other improvements, including: a reconstructed boat launching ramp; a reconstructed boarding dock; a new low freeboard dock for launching kayaks and non-motorized and other small motorized (less than 24-foot) craft; a repaved and expanded parking lot with 18 parking spaces, including 11 spaces for cars and trailers, 5 spaces for cars, and 2 ADA accessible spaces (1 for a single car and 1 for car and trailer); a new restroom facility with septic tanks; a camping area with five (5) tent campsites and one (1) host trailer site; and an ADA accessible path between the campsite, parking lot, restroom facility, and the launching ramp.

Project components are described below.

Table A identifies the types and quantities of material to be removed and disposed.

Item	Quantity
Launch ramp, timber	1,300 square feet
Piles, timber	21 piles
Access pier, timber	45 square feet
Gangway, aluminum	80 square feet
Boarding dock, aluminum	240 square feet
Abandoned boarding dock, aluminum	120 square feet
Pavement, asphalt	4,100 square feet
Vegetation clearing (shrubs and herbaceous invasive species)	10,000 square feet
Ramp demolition and construction and accumulated sediment removal	300 cubic yards

Table A: Demolition Items

Notes:

- 1. The launch ramp includes timber beams, joists and other framing members.
- 2. Based on the original design drawings and the 2013 topographic survey, it is estimated that there are a total of 21 timber piles; 4 piles are below water and not visible. Sixteen (16) piles support the launching ramp, 4 piles support the access pier (2 support both the launch ramp and the access pier), 2 piles anchor the boarding dock, and 1 pile is connected to the abandoned boarding dock. The elevation at the top of the dock anchor piles is approximately 11.5 feet NAVD. The demolition specifications would require that timber piles be extracted, but depending on their condition this might not be possible and the piles may have to be cut off at the ground line.
- 3. Three float sections would be removed, two of which make up the boarding dock. In 1987 the third was abandoned because of the buildup of sediment. It is located under the gangway, but supports the end of the gangway, and will also be removed.
- 4. The asphalt pavement quantity to be removed is the segment of the pavement that has failed and needs to be reconstructed, and the segment in the access road to reduce the width.
- 5. Vegetation clearing is for the ground area between the upper access road and the lower parking lot, and for the campsite area. Clearing and grubbing is required to construct the ADA path, the restroom foundation, and the campsite. The quantity listed above is approximate.

6. Sediment has accumulated on top of the ramp and would have to be removed to perform demolition. Additional excavation would be required to construct the new ramp. This material would be dried onsite and used as fill in the campground area as appropriate.

Table B contains a list of the proposed features with quantities to be constructed or installed. Comments on the project improvements follow the table. Proposed features are shown on Figure 4.

Table B. Project Items

Item	Quantity
Launch ramp, concrete panels	2,200 square feet
Piles, 16-inch concrete	21 each
Boarding dock gangway	120 square feet
Boarding dock	360 square feet
Low freeboard dock and access ramp	240 square feet
Restroom foundation & concrete apron	820 square feet
ADA path between parking area and restroom, concrete	725 square feet
Pavement, asphalt resurfacing	23,900 square feet
Pavement, asphalt replacement	2,100 square feet
Pavement, asphalt new	1,700 square feet
Parking stalls, car and trailer	11 each
Parking stalls, ADA car and trailer	1 each
Parking stalls, car	5 each
Parking stalls, ADA van	1 each
Restroom, CMU building	1 each
Campsites, tent	5 each
Campsite, host	1 each

Notes:

- 1. The launch ramp foundation would consist of concrete piles and beams.
- 2. The concrete ramp panels would be 16 feet wide to provide a one lane launch ramp and to support the boarding access floats when they are on the ground.
- 3. The concrete piles would be either round, square or hexagonal.
- 4. Three to four sections of 6-foot wide boarding floats totaling 60 feet in length would be constructed. The design freeboard of the floats would be 14 to 18 inches. Access to the boarding floats would be via a 30-foot long aluminum gangway that would be connected to a concrete abutment at the top of the concrete ramp.
- 5. The low freeboard dock (LFD) would have a freeboard of 6 to 8inches. A transition platform and ramp would provide access between the boarding dock and the LFD. The dock would be approximately 12 feet wide by 16 feet long (192 square feet), and the access platform and ramp would be about 48 square feet. The dock would include an ADA designed transfer platform to assist accessibility into and out of kayaks, and a ramp to improve launching kayaks.
- 6. The restroom foundation would consist of a cast-in-place (CIP) concrete retaining wall system with a cast-in-place floor. Two (2) septic tanks would be installed as part of the foundation work.
- 7. The complete ADA accessible path from the campsite to the launching ramp would consist of a 95-foot long asphalt section through the parking lot, a 130-foot long concrete section from

the parking lot to the restroom, and a 42-foot long asphalt section from the restroom to the launching ramp. A small retaining wall and imported backfill would be used to construct the foundation for the path from the parking lot to the restroom.

- 8. The parking lot and drive aisles would be resurfaced and in part replaced. Approximately 2,100 square feet of the repaving would include removal and reconstruction of a section that has failed. The expansion would involve 1,300 square feet to create five (5) parking stalls and one (1) ADA parking stall parking stalls near the campsite, and 400 square feet near the restroom to improve access to three (3) of the improved trailer stalls. Approximately 2,000 square feet of the access road would be reduced. The total asphalt area would be 27,700 square feet, approximately 300 square feet less than the existing asphalt paved area.
- 9. The restroom would be a concrete masonry unit building, approximately 270 square feet in size. No power would be available at the site. The restroom would be equipped with solar panels and shielded lighting with motion sensor and photocell.
- 10. Five (5) tent campsites and one (1) host trailer site would be constructed.

In addition to the facilities described above, SCRP would install a vegetated swale from the shallow concrete spillway across the access road near the eastern boundary of the project site behind and around the proposed campsites to the northern project boundary. The area of the proposed swale would be approximately 5,400 square feet. SCRP would also remove approximately 1,147 square feet of perennial pepperweed (*Lepidium latifolium*) on the project site. As described further in Section IV, Biological Resources, perennial pepperweed is a noxious weed and occurs in dense patches on the levee and in the adjacent marsh.

<u>Construction Method.</u> The main project construction components include the launch ramp and related structures, the restroom foundation, the ADA accessible path, and the parking lot. Construction of the launch ramp would be performed by both water-based and land-based equipment. Marine equipment would be required for installing piles (sheet piles, foundation piles and anchor piles) beyond the reach of land-based equipment since it is not cost effective to use equipment large enough to do the entire project from land. All equipment and materials would be delivered by land. Marine equipment would be placed in the water using the existing launch ramp and/or a land-based crane.

Water-based work would be performed via a crane placed on a portable barge. A second barge would be used to stage materials. Prior to the commencement of work, a silt curtain would be placed, by water-based crane, around the launch ramp and equipment to control sediment. It is estimated that up to 2 feet of sediment has accumulated on the lower end of the ramp. This accumulated sediment would be removed prior to performing demolition. The wet material would be dried onsite and graded into acceptable open areas. Marine equipment would be used to demolish the existing ramp, drive the outer portion (toward the slough) of the concrete foundation and anchor piles, and install the cofferdam.

A cofferdam is a temporary structure that allows excavation to be performed and new construction to be conducted under "dry conditions". The cofferdam would also help to control sediment at the site. The structure would be a three-sided vertical wall that would surround the ramp construction area within the tide zone. The cofferdam would consist of steel sheet piles.

This page intentionally left blank.



I:\SOG1401\GIS\Maps\Draft IS-MND\Figure 4_Proposed Project.mxd (11/29/2017)

This page intentionally left blank.

CEQA INITIAL STUDY/MITIGATED NEGATIVE DECLARATION HUDEMAN SLOUGH BOAT LAUNCH IMPROVEMENT PROJECT SONOMA COUNTY, CALIFORNIA

The remaining concrete foundation and 6 landward anchor piles would be installed utilizing a landbased crawler crane. Additional excavation of sediment would be required to construct the launch ramp foundation and prepare the final grade. The total ramp demolition and construction sediment excavation quantity is estimated at 150 cubic yards. The majority of the dredge spoils will be placed in the east corner of the site to level out the camping area. Remaining material will be off-hauled to an acceptable location off-site.

The new boarding floats would be delivered to the job site by flatbed truck, placed into the water by the land-based crane and connected in place with specified hardware.

In summary, the construction sequence for the launch ramp component of the project would be as follows:

- Launch barges and marine equipment.
- Install silt screen.
- Excavate sediment covering the existing ramp.
- Perform demolition with marine equipment.
- Drive portion of piles, including cofferdam, with marine equipment.
- Drive remaining piles, including cofferdam, with land-based equipment.
- Dewater the inside area of the cofferdam with pumps and maintain dry conditions by intermittent pumping, as necessary, throughout the duration of cofferdam use.
- Excavate remainder of sediment for construction of the launch ramp foundation.
- Cut off concrete piles, drill and dowel piles, and form and pour caps.
- Either set precast panels, or form and pour ramp in place.
- Upon completion of launch ramp work, remove the sheet piles.
- Use the new ramp to remove the marine equipment.

The restroom foundation and the ADA accessible path between the parking lot and the restroom would be constructed during or after the construction of the launch ramp. This work would require excavation and grading, and pouring cast-in-place concrete. Any excess excavated material would be used onsite. Imported soil may be necessary to complete the grading for the restroom and ADA path. Two (2), 1,000 gallon polyethylene septic tanks would be installed within the restroom foundation vault on a cast-in-place floor.

The parking lot construction would involve replacement of a deteriorated section (2,200 square feet), construction of two (2) new sections (2,475 square feet), and repaying of the remaining portion of the parking lot and entry drive aisle (26,566 square feet). This work would also involve striping the parking stalls, and striping ADA paths in the parking lot and between the restroom area and the launching ramp. The payement work would be performed after the launch ramp and the restroom foundation are completed.

As described above, SCRP would install a vegetated swale from the shallow concrete spillway across the access road near the eastern boundary of the project site behind and around the area of the

proposed campsites to the northern project boundary. Grading for the proposed swale would occur before the parking lot paving; however, planting of the swale would be done following the completion of paving.

Best Management Practices. Best Management Practices (BMP) would be required to control sediment during construction. At a minimum these would include the following:

- Install a silt screen in the slough around the marine work area.
- Install a temporary cofferdam.
- Install straw wattles along the top of the bank between the parking lot and the marsh, and along the lower edge of the site.
- Designate an equipment fueling, cleaning, and maintenance area away from the top of the bank in the lower part of the existing parking lot.

Surrounding land uses and setting:

The project study area encompasses the existing Hudeman Slough boat launch facility, which includes a boat launch that can accommodate non-motorized and small motorized boats up to 24 feet and a parking lot with 18 parking spaces which can accommodate 5 vehicles, 11 vehicles and trailers and includes 2 ADA parking spaces (one vehicle space and one space for a van or vehicle with trailer). The project site is located in an isolated area with no existing services. Access to the site is from Highway 12 at Ramal Road, continuing 3.7 miles south and east to Skaggs Island Road, and then 1.4 miles south to the site. The project site supports mostly ruderal or invasive species on the inboard side of the existing levee and brackish marsh on the outboard side of the existing levee. The area inboard of the levee has been disturbed by grading for the existing launch facility parking area and for levee construction. Surrounding land uses include undeveloped, rural/ agricultural land, and water. A (3-acre remote control model airplane facility located just north of the project site is accessed through the launch ramp parking lot.

Vegetation on the project site consists of brackish marsh, ruderal land, coyote brush, coyote brush/French broom and non-native trees. Brackish marsh supports a variety of species including pickleweed (*Salicornia pacifica*), marsh gumplant (*Grindelia stricta* ssp. *angustifolia*), bulrush consisting of *Schoenoplectus* sp., lkali bulrush (*Bolboschoenus* sp.), and cord grass (*Spartina foliosa*). The ruderal vegetation consists of a dense growth of non-native species, including ripgut brome (*Bromus diandrus*), wild oats (*Avena* sp.), hare barley (*Hordeum murinum* ssp. *leporinum*), annual fescue (*Festuca* sp.), hairy cat's ear (*Hypochaeris radicata*), vetch (*Vicia sativa*), and bur clover (*Medicago polycarpa*). Other non-native ruderal species include fennel (*Foeniculum vulgare*), stinkwort (*Dittrichia graveolens*), yellow star-thistle (*Centaurea solstitialis*), and bull thistle (*Cirsium vulgare*). Coyote brush (*Baccharis pilularis*) grows on the levee and in patches within the ruderal area. French broom (*Cytisus monspeliensus*) grows in association with coyote brush in large patches on the inboard side of the levee. Blue gum (*Eucalyptus globulus*) and black locust (*Robinia pseudoacacia*) occur inboard of the levee.

Other public agencies with approval authority:

- U.S. Army Corps of Engineers (Section 10 of the Rivers and Harbors Act and Section 404 of the Clean Water Act [application for both would be simultaneous with the Joint Aquatic Resources Permit Application {JARPA}])
- California Department of Fish and Wildlife (Streambed Alteration Agreement [part of JARPA]))
- Regional Water Quality Control Board (Water Quality Certification or Waste Discharge Requirements [part of JARPA])
- State Water Resources Control Board (National Pollutant Discharge Elimination System (NPDES) General Permit for Storm Water Discharges Associated with Construction Activity)
- Sonoma County Permit and Resource Management Department (Building Permit)
- Wildlife Conservation Board (funding authority)
- California State Lands Commission (State Lands Commission permit)
- San Francisco Bay Conservation and Development Commission (Bay Conservation and Development Commission Permit [part of JARPA])
- United States Fish and Wildlife Service (as part of the Corps permit, they will issue an incidental take permit for the listed terrestrial species that occur by the project under Section 7 of the Federal Endangered Species Act)
- National Marine Fisheries Service (as part of the Corps permit, they will issue an incidental take permit for the Salmonids and other listed aquatic species that occur by the project under Section 7 of the Federal Endangered Species Act)

ENVIRONMENTAL FACTORS POTENTIALLY AFFECTED

The environmental factors checked below would be potentially affected by this project, involving at least one impact that is a "Potentially Significant Impact" or "Less than Significant with Mitigation Incorporated" as indicated by the checklist on the following pages.

Х	Aesthetics Agricultural & Forest	Greenhouse Gas Emissions Hazards & Hazardous Materials		Population/Housing Public Services
	Resources			
Х	Air Quality	Hydrology/Water Quality	Х	Recreation
Х	Biological Resources	Land Use/Planning		Transportation/Traffic
Х	Cultural Resources	Mineral Resources		Utilities/Service Systems
	Geology/Soils	Noise	Х	Mandatory Findings of
				Significance

Determination. (To be completed by the Lead Agency.)

On the basis of this initial evaluation:

I find that the proposed project COULD NOT have a significant effect on the environment, and a NEGATIVE DECLARATION will be prepared.

Χ I find that although the proposed project could have a significant effect on the environment, there will not be a significant effect in this case because revisions in the project have been made by or agreed to by the project proponent. A MITIGATED NEGATIVE DECLARATION will be prepared.

I find that the proposed project MAY have a significant effect on the environment, and an ENVIRONMENTAL IMPACT REPORT is required.

I find that the proposed project MAY have a "potentially significant impact" or "potentially significant unless mitigated" impact on the environment, but at least one effect 1) has been adequately analyzed in an earlier document pursuant to applicable legal standards, and 2) has been addressed by mitigation measures based on the earlier analysis as described on attached sheets. An ENVIRONMENTAL IMPACT REPORT is required, but it must analyze only the effects that remain to be addressed.

I find that although the proposed project could have a significant effect on the environment, because all potentially significant effects (a) have been analyzed adequately in an earlier EIR or NEGATIVE DECLARATION pursuant to applicable standards, and (b) have been avoided or mitigated pursuant to that earlier EIR or NEGATIVE DECLARATION, including revisions or mitigation measures that are imposed upon the proposed project, nothing further is required.

Steve Ehret, Park Planning Manager Sonoma County Regional Parks

11/30/17 Date

EVALUATION OF ENVIRONMENTAL IMPACTS

This section identifies the environmental impacts of this project by answering questions from the Environmental Checklist Form, Appendix G of the State CEQA Guidelines. The environmental issues evaluated in this chapter include:

Aesthetics

Agricultural & Forest Resources

Air Quality

Biological Resources

Cultural Resources

Geology/Soils

Greenhouse Gas Emissions

Hazards and Hazardous Materials

Hydrology and Water Quality

Land Use and Planning

Mineral Resources

Noise

Population and Housing

Public Services

Recreation

Transportation/Traffic

Utilities and Service Systems

Mandatory Findings of Significance

All analyses take into account the entire action involved, including off-site as well as on-site, cumulative as well as project-level, indirect as well as direct, and construction as well as operational impacts. For each item, one of four responses is given:

Potentially Significant Impact is appropriate if there is substantial evidence that an effect is significant, or where the established threshold has been exceeded. If there are one or more "Potentially Significant Impact" entries when the determination is made, an Environmental Impact Report (EIR) may be required.

Less Than Significant with Mitigation Incorporated applies where the incorporation of mitigation measures would reduce an effect from Potentially Significant Impact to a Less Than Significant Impact. Mitigation measures are prescribed to reduce the effect to a less than significant level.

Less Than Significant applies when the project will affect or is affected by the environment, but based on sources cited in the report, the impact will not have an adverse effect. For the purpose of this

report, beneficial impacts are also identified as less than significant. The benefit is identified in the discussion of impacts, which follows each checklist category.

A No Impact answer is adequately supported if referenced information sources show that the impact simply does not apply to projects like the one involved. A No Impact Answer is explained where it is based on project-specific factors as well as general standards.

Each question on the checklist was answered by evaluating the project as proposed, that is, without considering the effect of any added mitigation measures. The checklist includes a discussion of the impacts and mitigation measures that have been identified. Sources used in this Initial Study are numbered and listed at the end of this report.

The applicant has agreed to accept all mitigation measures listed in this checklist.

I. AESTHETICS.

Would the project:	Potentially Significant Impact	Less Than Significant With Mitigation Incorporated	Less Than Significant Impact	No Impact
a) Have a substantial adverse effect on a scenic vista?			Х	
b) Substantially damage scenic resources, including, but not limited to, trees, rock outcroppings, and historic buildings within a State scenic highway?				Х
c) Substantially degrade the existing visual character or quality of the site and its surroundings?			Х	
 d) Create a new source of substantial light or glare which would adversely affect day or nighttime views in the area? 			Х	

Affected Environment

The visual landscape in the project area is largely undeveloped and the project site is located in an isolated area with no existing services. The project site consists of an existing boat launch facility and associated parking lot. The facility is located on property owned by the California Department of Fish & Wildlife (CDFW) and the California Wildlife Conservation Board, but is maintained under agreement by Sonoma County Regional Parks (SCRP). A remote control model airplane site located just north of the project site is accessed through the launch ramp parking lot. Surrounding land uses consist of undeveloped, rural/agricultural land, and the Skaggs Island former naval base property. Water uses at the project site include kayaking, fishing, and other non-motorized and small (less than 24-foot) motorized boating activities.

The project site supports mostly ruderal or invasive species in the upland areas with brackish marsh habitat located on the outboard side of the existing levee. The area inboard of the levee has been disturbed by grading for the existing launch facility parking area and for levee construction. Other vegetation types in the project area include coyote brush, coyote brush/French broom and non-native trees.

Discussion

a) Have a substantial adverse effect on a scenic vista?

Less Than Significant Impact. According to Figure OSRC-1, Scenic Resource Areas in the Sonoma County General Plan (2008, as amended 2016), the project site is not located within an area designated as a Scenic Landscape Unit or Scenic Corridor. Areas north of Ramal Road and west along Highway 121 are designated Scenic Landscape Units. The project site is relatively flat and the surrounding area is undeveloped allowing for unobstructed views of the surrounding landscape (e.g., fields and marshlands) and distant mountains.

Visible elements of the proposed project would include the new boat launch ramp, reconstructed boarding dock, new low freeboard dock, expanded parking lot, restroom facility, campground and paths. The majority of the project elements would be at-grade or low-standing and are not expected to impair surrounding views. Therefore, this impact would be less than significant.

Construction activities associated with demolition of the existing launch ramp and installation of proposed improvements would be visible from adjacent uses and public roadways. However, the equipment (e.g., crane, barge, pile driver) required for construction would only be visible temporarily. As described above, upon completion, project elements would be at grade or low-standing. Therefore, impacts to scenic vistas would be less than significant.

b) Substantially damage scenic resources, including, but not limited to, trees, rock outcroppings, and historic buildings within a State Scenic Highway?

No Impact. The project site is not located within the vicinity of a State Scenic Highway (Caltrans 2014) and, therefore, no impacts to scenic resources within a State Scenic Highway would occur with implementation of the proposed project.

c) Substantially degrade the existing visual character or quality of the site and its surroundings?

Less Than Significant Impact. The Sonoma County General Plan (Sonoma County 2008, as amended 2016) recognizes the importance of the County's rural landscape, including its "diverse and beautiful scenic resources." Goals and policies in the Sonoma County General Plan promote the preservation of the County's rural and natural character and the regulation of development in rural areas. The proposed project would not substantially degrade the existing visual character or quality of the site and its surroundings. Implementation of the proposed project would replace/upgrade existing facilities (e.g., launch ramp, parking lot) and construct new facilities (e.g., restroom, campsites, and paths). These features would be at-grade or low-standing and would be constructed with similar materials and at a similar scale to existing facilities. As described above, construction activities associated with the demolition and installation would be visible from adjacent uses and public roadways. However, construction equipment would only be visible temporarily. Therefore, impacts to the existing visual character or quality of the site would be less than significant.

d) Create a new source of substantial light or glare which would adversely affect day or nighttime views in the area?

Less Than Significant Impact. The project site is located in an isolated, undeveloped area with little to no development. Vehicle head and tail lights on area roadways and lighting associated with private residences are the only existing sources of light and glare in the project area. The proposed project would replace the existing boat launch ramp and parking area, and install pads for six campsites. No light standards would be installed as part of the proposed project. A restroom would be installed, but would have no electrical facilities. Very limited nighttime lighting would result from use of the proposed campsites, including the camp host site. However, this lighting would not be substantial and would not adversely affect nighttime views in the area. Therefore, the proposed project would not create a new source of light or glare, which would adversely affect day or nighttime views. This impact would be less than significant.

II. AGRICULTURAL AND FOREST RESOURCES.

sig Ca (19 op far inc age De inv Pro	determining whether impacts to agricultural resources are nificant environmental effects, lead agencies may refer to the lifornia Agricultural Land Evaluation and Site Assessment Model 097) prepared by the California Dept. of Conservation as an tional model to use in assessing impacts on agriculture and mland. In determining whether impacts to forest resources, cluding timberland, are significant environmental effects, lead encies may refer to information compiled by the California partment of Forestry and Fire Protection regarding the state's ventory of forest land, including the Forest and Range Assessment oject and the Forest Legacy Assessment project; and forest carbon assurement methodology provided in Forest Protocols adopted by	Potentially Significant	Less Than Significant With Mitigation	Less Than Significant	No
	California Air Resources Board. Would the project:	Impact	Incorporated	Impact	Impact
a)	Convert Prime Farmland, Unique Farmland, or Farmland of Statewide Importance (Farmland), as shown on the maps prepared pursuant to the Farmland Mapping and Monitoring Program of the California Resources Agency, to a non- agricultural use?				Х
b)	Conflict with existing zoning for agricultural use, or a Williamson Act contract?			Х	
c)	Conflict with existing zoning for, or cause rezoning of, forest land (as defined in Public Resources Code section 12220(g)), timberland (as defined by Public Resources Code section 4526), or timberland zoned Timberland Production (as defined by Government Code section 51104(g))?				X
d)	Result in the loss of forest land or conversion of forest land to non-forest use?				Х
e)	Involve other changes in the existing environment, which, due to their location or nature, could result in conversion of Farmland, to non-agricultural use or conversion of forestland to non-forest use?			Х	

Affected Environment

The project site is mapped as "Other Land" by the California Department of Conservation Farmland Mapping and Monitoring Program (FMMP) (California Department of Conservation, Division of Land Resource Protection 2014). Other Land is not included in any other mapping category. Common examples include: low density, rural residential development; brush, timber, wetland and riparian areas not suitable for livestock grazing; confined livestock, poultry, or aquaculture facilities; strip mines; borrow pits; and water bodies smaller than 40 acres.

The project site consisting of approximately 3.5 acres within a 4.71 acre parcel, is zoned for Land Extensive Agriculture with a Biotic Resource Overlay (Sonoma County 2013). The purpose of the Land Extensive Agriculture zoning designation is to enhance and protect lands best suited for permanent agricultural use and capable of relatively low production per acre of land. The Biotic Resource Overlay is intended to protect biotic resource communities including critical habitat areas and riparian corridors for their habitat and environmental value.

The California Land Conservation Act of 1965, commonly referred to as the Williamson Act, enables local governments to enter into contracts with private landowners for the purpose of restricting

specific parcels of land to agricultural or related open space use. The project site is not under a Williamson Act contract (Sonoma County 2013).

No forest land or timberland is identified on or near the project site, and the project site is not zoned for forest or timber uses.

Discussion

a) Convert Prime Farmland, Unique Farmland, or Farmland of Statewide Importance (Farmland), as shown on the maps prepared pursuant to the Farmland Mapping and Monitoring Program of the California Resources Agency, to a non-agricultural use?

No Impact. No Farmland is mapped on or near the project site. Therefore, the proposed project would not convert Prime Farmland, Unique Farmland or Farmland of Statewide Importance to a non-agricultural use.

b) Conflict with existing zoning for agricultural use, or a Williamson Act contract?

Less Than Significant Impact. As described above, the project site is zoned for Land Intensive Agriculture and surrounding lands are cultivated with vineyards and other agricultural uses. However, implementation of the proposed project would not convert the site to a non-agricultural use nor would the proposed project interfere with surrounding agricultural activities after project completion or during construction. The proposed project would entail demolition of the existing boat launch ramp and construction of new improvements (e.g., launch ramp, campsites, paths, and restroom) within the site of the existing boat launch facility. This area is not currently in agricultural use. Therefore, the proposed project would not conflict with existing agricultural production or existing zoning for agricultural use. This impact would be less than significant. The project site is not under a Williamson Act contract; therefore, the proposed would not conflict with a Williamson Act contract.

c) Conflict with existing zoning for, or cause rezoning of, forest land (as defined in Public Resources Code section 12220(g)), timberland (as defined by Public Resources Code section 4526), or timberland zoned Timberland Production (as defined by Government Code section 51104(g))?

No Impact. The project area contains no forest or timberland and is not zoned for forest land, timberland, or timberland production.

d) Result in the loss of forest land or conversion of forest land to non-forest use?

No Impact. See response II(c) above.

e) Involve other changes in the existing environment which, due to their location or nature, could result in conversion of Farmland, to non-agricultural use or conversion of forest land to non-forest use?

No Impact. See responses II (a) and II(c) above.

III. AIR QUALITY.

air	here available, the significance criteria established by the applicable quality management or air pollution control district may be relied on to make the following determinations. Would the project:	Potentially Significant Impact	Less Than Significant With Mitigation Incorporated	Less Than Significant Impact	No Impact
a)	Conflict with or obstruct implementation of the applicable air quality plan?			Х	
b)	Violate any air quality standard or contribute substantially to an existing or projected air quality violation?		Х		
c)	Result in a cumulatively considerable net increase of any criteria pollutant for which the project region is non-attainment under an applicable federal or State ambient air quality standard (including releasing emissions which exceed quantitative thresholds for ozone precursors)?		X		
d)	Expose sensitive receptors to substantial pollutant concentrations?		Х		
e)	Create objectionable odors affecting a substantial number of people?			Х	

Affected Environment

The main purpose of an air quality plan is to bring an area into compliance with the requirements of Federal and State air quality standards. Air quality plans describe air pollution control strategies to be implemented by a city, county, or region. The project site is under the jurisdiction of the Bay Area Air Quality Management District (BAAQMD), which regulates air quality in the San Francisco Bay Area. Air quality conditions in the San Francisco Bay Area have improved significantly since the BAAQMD was created in 1955. Ambient concentrations of air pollutants and the number of days during which the region exceeds air quality standards have fallen substantially. In Southern Sonoma County and the rest of the air basin within the BAAQMD, exceedances of air quality standards occur primarily during meteorological conditions conducive to high pollution levels, such as cold, windless winter nights or hot, sunny summer afternoons.

The Air Monitoring Program of the BAAQMD operates a 28-station monitoring network which provides the data required to determine whether the Bay Area is in compliance with State and federal air quality standards. Pollutant monitoring results for the years 2011 to 2013 at the Sonoma County ambient air quality monitoring station is described below.

Ozone levels, as measured by peak concentrations and the number of days over the State 1-hour standard, have declined substantially as a result of aggressive programs by the BAAQMD and other regional, State and federal agencies. The reduction of peak concentrations represents progress in improving public health; however the Bay Area still exceeds the State standard for 1-hour and 8-hour ozone levels. In addition, the Bay Area was designated as a nonattainment area for the federal 8-hour ozone level. Exceedances of the State's 1-hour standard have not been recorded at the Sonoma air monitoring stations from 2011 to 2013. In addition, there have been no exceedances of the State standard over the 3-year period and no exceedances of the federal 8-hour standard during the 3-year period (California Air Resources Board 2014). National and State standards have also been established for fine particulate matter (diameter 2.5 microns or less, $PM_{2.5}$), over 24-hour and yearly averaging periods. Fine particulate matter, because of the small size of individual particles, can be especially harmful to human health. Fine particulate matter is emitted by common combustion sources such as cars, trucks, buses and power plants, in addition to ground-disturbing activities. $PM_{2.5}$ levels did not exceed the federal 24-hour standards at any time between 2011 and 2013.

The Bay Area is an unclassified area for the federal PM_{10} standard and a nonattainment area at the State level. An "unclassified" designation signifies that data does not support either an attainment or nonattainment status. No exceedances of the federal or state PM_{10} standards have been recorded at the monitoring station from 2011 to 2013. Furthermore, no exceedances of the State or federal carbon monoxide (CO) standards have been recorded at the monitoring stations during the 3-year period. The Bay Area is currently considered an attainment area for State and federal CO standards (California Air Resources Board 2014).

Discussion

a) Conflict with or obstruct implementation of the applicable air quality plan?

Less Than Significant Impact. The air quality plan applicable to the project area is the BAAQMD's Bay Area 2010 Clean Air Plan (Clean Air Plan), which was adopted on September 15, 2010 (BAAQMD 2010). The Clean Air Plan is a comprehensive plan to improve Bay Area air quality and protect public health. The Clean Air Plan defines control strategies to reduce emissions and ambient concentrations of air pollutants; safeguard public health by reducing exposure to air pollutants that pose the greatest heath risk, with an emphasis on protecting the communities most heavily affected by air pollution; and reduce greenhouse gas emissions to protect the climate.

Consistency with the Clean Air Plan is determined by whether or not the proposed project would result in significant and unavoidable air quality impacts or hinder implementation of control measures (e.g., excessive parking or preclude extension of transit lane or bicycle path). The proposed project would improve an existing boat launch facility. Implementation of the proposed project would not increase population, vehicle trips, or vehicle miles traveled. In addition, as indicated in the analysis that follows, the proposed project would result in less-than-significant operational and construction-period emissions. Therefore, the project supports the goals of the Clean Air Plan and would not conflict with any of the control measures identified in the plan or designed to bring the region into attainment. A less than significant impact would occur and no mitigation is required.

b) Violate any air quality standard or contribute substantially to an existing or projected air quality violation?

Less Than Significant With Mitigation Incorporated. Air pollutant emissions associated with the proposed project would occur over the short-term in association with construction activities, such as vehicle and equipment use. The project would not generate long-term regional emissions as described below.

Short-Term (Construction) Emissions. Construction activities could generate exhaust emissions from utility engines, on-site heavy duty construction vehicles, equipment hauling materials to and from the site, and motor vehicles transporting construction crews. Exhaust emissions during

construction would vary daily as construction activity levels change. The use of construction equipment would result in localized exhaust emissions.

The project would require the operation of approximately 2-3 pieces of equipment at any given time during the construction period. The BAAQMD screening size (the size for which additional emission analysis would be required to determine if a project would exceed the daily emission threshold) is 67 acres for City Park or for example, 6 acres for more intensive land uses such as offices space or retail space. The proposed project is approximately 3.5 acres, which is well below the screening size for any land use type and would therefore not approach or exceed the BAAQMD's screening criteria and would not have a significant impact related to construction emissions.

Fugitive dust emissions are associated with excavation, land clearing, exposure, and cut-and-fill operations. Dust generated daily during construction would vary substantially, depending on the level of activity, the specific operations, and weather conditions. On a limited basis, sensitive receptors in the vicinity and on-site workers may be exposed to blowing dust, depending on the prevailing wind. BAAQMD specifies mitigation measures for dust control related to construction projects. These mitigation measures are intended to reduce PM_{10} emissions to less-thansignificant levels during the construction period. Implementation of Mitigation Measure AIR-1, described below would reduce this short-term construction period air quality impact to a less than significant level.

<u>Mitigation Measure AIR-1</u>: Consistent with guidance from the Bay Area Air Quality Management District, the following controls shall be implemented at the construction site to control construction emissions:

- All exposed surfaces (e.g., parking areas, staging areas, soil piles, graded areas, and unpaved access roads) shall be watered to control dust and other particulate pollutants as needed to control construction emissions.
- All haul trucks transporting soil, sand, or other loose material off-site shall be covered.
- All visible mud or dirt track-out onto adjacent public roads shall be removed using wet power vacuum street sweepers at least once per day. The use of dry power sweeping shall be prohibited.
- All vehicle speeds on unpaved roads shall be limited to 15 mph.
- All roadways, driveways, and sidewalks to be paved shall be completed as soon as possible.
- Idling times shall be minimized either by shutting equipment off when not in use or reducing the maximum idling time to 5 minutes (as required by the California Code of Regulations [CCR]). Clear signage shall be provided for construction workers at all access points regarding maximum idling time.
- All construction equipment shall be maintained and properly tuned in accordance with manufacturer's specifications. All equipment shall be checked by a certified mechanic and determined to be running in proper condition prior to operation.

• The contractor shall post a publicly visible sign with the telephone number and person to contact regarding dust complaints. This person shall respond and take corrective action within 48 hours. The SCRP phone number shall also be visible to ensure compliance with applicable regulations.

The BAAQMD has established these measures as effective mitigation to reduce fugitive particulate matter emissions associated with project construction to a less than significant level.

During the construction period, the Project Review Planner shall verify that dust control measures are included and are implemented at the project site.

Long-Term (Operational) Emissions. Long-term air emissions impacts are associated with any change in permanent use of the project site by on-site stationary and off-site mobile sources that substantially increase vehicle trip emissions. No stationary sources of emissions are proposed as part of the project. Once completed, the proposed project would not generate significant vehicle or other emissions. Use of the Hudeman Slough boat launch facility is anticipated to be similar to existing conditions. Therefore, long-term operation of the proposed project would not contribute substantially to an existing or projected air quality violation.

c) Result in a cumulatively considerable net increase of any criteria pollutant for which the project region is non-attainment under an applicable federal or State ambient air quality standard (including releasing emissions which exceed quantitative thresholds for ozone precursors)?

Less Than Significant With Mitigation Incorporated. As discussed in Section III.b, with implementation of Mitigation Measure AIR-1, construction of the proposed project would not be expected to result in significant levels of criteria air pollutants or pollutant precursors, while operation of the project would not generate air emissions. Mitigation Measure AIR-1, described above, requires the project contractor to implement specific measures to control dust during project construction. Implementation of these measures would reduce PM₁₀ emissions to less-than-significant. Therefore, construction and operation of the project would not significantly contribute cumulatively to pollution levels in the air basin. This impact is considered less than significant with mitigation incorporated.

d) Expose sensitive receptors to substantial pollutant concentrations?

Less Than Significant With Mitigation Incorporated. The proposed project is located in an isolate, rural area. No sensitive receptors are located in proximity to the site. Construction of the proposed project may expose surrounding land uses to airborne particulates and fugitive dust, as well as a small quantity of pollutants associated with the use of construction equipment (e.g., diesel-fueled vehicles and equipment). However, no sensitive receptors are located in proximity to the project site. Further, implementation of Mitigation Measure AIR-1, described above, which requires the project contractor to implement measures to reduce fugitive dust during construction, would reduce construction-related emissions to a less than significant level. As discussed in Section III.b, the proposed project would not result in any long-term air quality impacts. Therefore, nearby sensitive receptors would not be exposed to substantial pollutant concentrations.

e) Create objectionable odors affecting a substantial number of people?

Less Than Significant Impact. The *BAAQMD CEQA Guidelines* lists potential odor sources that could cause significant environmental impacts. The types of operations that would occur on the project site are not included in this list and would not generate objectionable odors. Some objectionable odors could be generated from the operation of diesel-powered construction equipment during the project construction period. However, these odors would be short-term in nature and would not result in permanent impacts to surrounding land uses, including sensitive receptors in the vicinity of the project site. Implementation of the proposed project would not create objectionable odors affecting a substantial number of people or subject persons to objectionable odors.

IV. BIOLOGICAL RESOURCES.

W	ould the project:	Potentially Significant Impact	Less Than Significant With Mitigation Incorporated	Less Than Significant Impact	No Impact
a)	Have a substantial adverse effect, either directly or through habitat modifications, on any species identified as a candidate, sensitive, or special status species in local or regional plans, policies, or regulations, or by the California Department of Fish and Wildlife or U.S. Fish and Wildlife Service?		X		
b)	Have a substantial adverse effect on any riparian habitat or other sensitive natural community identified in local or regional plans, policies, regulations, or by the California Department of Fish and Wildlife or U.S. Fish and Wildlife Service?		X		
c)	Have a substantial adverse effect on federally protected wetlands as defined by Section 404 of the Clean Water Act (including, but not limited to, marsh, vernal pool, coastal, etc.) Through direct removal, filling, hydrological interruption, or other means?			Х	
d)	Interfere substantially with the movement of any native resident or migratory fish or wildlife species or with established native resident or migratory wildlife corridors, or impede the use of native wildlife nursery sites?			Х	
e)	Conflict with any local policies or ordinances protecting biological resources, such as a tree preservation policy or ordinance?				Х
f)	Conflict with the provisions of an adopted Habitat Conservation Plan, Natural Community Conservation Plan or other approved local, regional, or State habitat conservation plan?				Х

LSA conducted a biological resources assessment of the project site that included background research, review of aerial photographs, and two field surveys. Prior to visiting the site, LSA searched the California Natural Diversity Database (CNDDB) (California Department of Fish and Wildlife [CDFW] 204) for records of special-status species within the Benicia, Cordelia, Cuttings Wharf, Mare Island, Napa, Novato, Petaluma Point, Petaluma River, Sears Point, and Sonoma USGS quadrangles. LSA biologist Clint Kellner visited the site on April 2, 2013 and July 29, 2014 to assess current habitat conditions and to evaluate the site's potential to support special-status plant and/or animal species. For the purpose of this IS/MND, special-status species are defined as follows:

- Species that are listed, formally proposed, or designated as candidates for listing as threatened or endangered under the federal Endangered Species Act (ESA)
- Species that are listed, or designated as candidates for listing, as rare, threatened, or endangered under the California Endangered Species Act (CESA)
- Plant species assigned to California Rare Plant Ranks 1A, 1B, and 2A and 2B
- Animal species designated as Species of Special Concern or Fully Protected by the California Department of Fish and Wildlife

- Species that meet the definition of rare, threatened, or endangered under Section 15380 of the CEQA guidelines
- Species considered to be a taxon of special concern by local agencies

Affected Environment

The project site consists of an existing boat launch facility with a paved parking lot. The area inboard of the levee has been disturbed in the past by grading for the parking area and levee construction and supports mostly ruderal or invasive species. Brackish marsh is located on the outboard side of the levee.

Vegetation on the site consists mostly of brackish marsh, ruderal, coyote brush, coyote brush/French broom, and non-native trees (Figure 5).

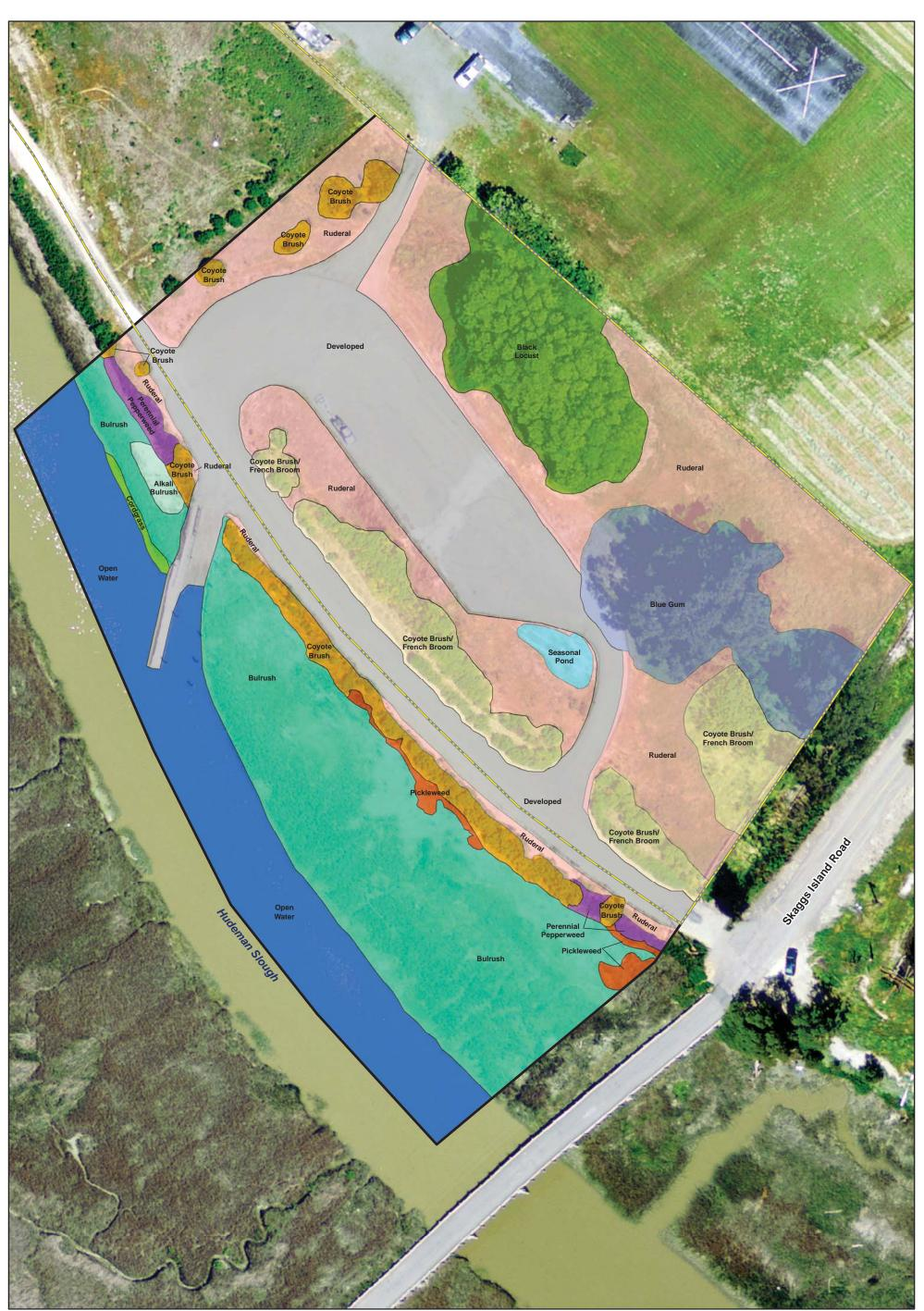
Brackish Marsh. The brackish marsh supports a variety of species including small patches of pickleweed (*Salicornia pacifica*) that grow at the upper edge of the marsh toward the levee. Marsh gumplant (*Grindelia stricta* ssp. *angustifolia*) also grows at the upper end of the marsh near the levee. Bulrush (*Schoenoplectus* sp.) dominates the brackish marsh and alkali bulrush (*Bolboschoenus* sp.) occurs in a small patch in the brackish marsh. Cord grass (*Spartina foliosa*) occurs in a small area at the outside edge of the bulrush. Brackish marsh habitat is extensive and occurs for miles upstream and downstream of the project site.

Seasonal Pond. A seasonal pond occurs at the edge of the asphalt parking lot. It was probably created by the grading for the road and earthmoving for the levee. The pond is likely to be considered a jurisdictional wetland based on the hydrophytic plant species present and indicators of wetland hydrology observed. Soils were not examined for hydric soil indicators. Hydrophytic plant species observed in the pond include curly dock (*Rumex crispus*), swamp Timothy (*Crypsis schoenoides*), nut sedge (*Cyperus eragrostis*), and bird's foot trefoil (*Lotus corniculatus*). This feature is seasonally inundated, containing water for several weeks to several months.

Ruderal. The ruderal vegetation consists of a dense growth of non-native species, including nonnative grasses and forbs. Non-native grasses that grow in this area include ripgut brome (*Bromus diandrus*), wild oats (*Avena* sp.), hare barley (*Hordeum murinum* ssp. *leporinum*), and annual fescue (*Festuca* sp.). The non-native grass grows in patches with a few non-native forbs, including hairy cat's ear (*Hypochaeris radicata*), vetch (*Vicia sativa*), and bur clover (*Medicago polymorpha*). The non-native forbs also grow in large stands where the grass is less dense. Large stands of the nonnative wild radish (*Raphanus* sp.) occur in the ruderal area. Other non-native ruderal species include fennel (*Foeniculum vulgare*), stinkwort (*Dittrichia graveolens*), yellow star-thistle (*Centaurea solstitialis*), and bull thistle (*Cirsium vulgare*). Two common native species that occur in this vegetation type include Spanish clover (*Acmispon americanus*) and dove weed (*Croton setigerus*).

Perennial pepperweed (*Lepidium latifolium*) is a noxious weed that occurs in dense patches on the levee and in the marsh.

This page intentionally left blank.





I:\SOG1401\GIS\Maps\Draft IS-MND\Figure 5_Land Cover.mxd (11/29/2017)

This page intentionally left blank.

CEQA INITIAL STUDY/MITIGATED NEGATIVE DECLARATION HUDEMAN SLOUGH BOAT LAUNCH IMPROVEMENT PROJECT SONOMA COUNTY, CALIFORNIA

Coyote Brush and Coyote Brush/French Broom. Coyote brush (Baccharis pilularis) grows on the levee and in patches within the ruderal area. It grows to 5 - 6 feet tall and at 50 percent or more cover. French broom (Cytisus monspeliensus) grows in association with coyote brush in large patches on the inboard side of the levee.

Non-native Trees. Blue gum (*Eucalyptus globulus*) and black locust (*Robinia pseudoacacia*) occur in the upland portion of the project site in the area proposed for campsites and restroom. The stand of blue gum consists of a large tree with five trunks, the largest of which is approximately five feet in diameter. The other trunks vary between 20 and 30 inches in diameter. Other eucalyptus trees within this stand average 10 inches in diameter. The understory consists of non-native grass. The black locust trees on the project site range from 3 to 6 inches in diameter, with one tree approaching 8 inches in diameter. The trees average 10 feet tall and the understory consists of non-native grass.

Wildlife. Wildlife that typically occur in brackish bulrush marshes and that typically occur in agricultural areas would be expected to occur on the project site. The brackish marsh of the project site extends downstream to the salt marshes of San Pablo Bay and upstream to other sloughs that are tributary to San Pablo Bay. Species observed in the marsh include: song sparrow (*Melospiza melodia*), marsh wren (*Cistothorus palustris*) and red-winged blackbird (*Agelaius phoeniceus*). Killdeer (*Charadrius vociferus*) that could forage on the bare mud at low tide, were observed on bare areas of the project site and long-billed curlew ((*Numenius americanus*) that could also forage in the bare mud at low tide were observed flying overhead.

Other species of birds observed on-site include American kestrel (*Falco sparverius*), loggerhead shrike (*Lanius ludovicianus*), house finch (*Haemorhous mexicanus*), California quail (*Callipepla californica*), American goldfinch (*Spinus tristis*), barn swallow (*Hirundo rustica*), and cliff swallow (*Petrochelidon pyrrhonota*). Cliff swallows are known to nest on the Skaggs Island Road Bridge spanning Hudeman Slough adjacent to the project site.

Mammals expected on the site include northern raccoon (*Procyon lotor*), striped skunk (*Mephitis mephitis*), and Virginia opossum (*Dildelphis virginiana*).

Special-status Species. The special-status species that are likely to occur on the project site are those that occur in brackish marsh or the aquatic habitat on the outboard side of the levee. The habitat on the inboard side of the levee has been altered from its original brackish marsh condition and in general, does not provide habitat for special-status plants and most of the potentially-occurring special-status animals. Tables C and D list the species that could potentially occur in the project area and the status, habitat, and likelihood of occurrence for each of the species.

Table C: Special-status Animal Species Potentially Occurring in the Vicinity of the Hudeman Slough Project Site, Sonoma County, California

Species	Status* (Federal/ State/CDFG)	Habitat Requirements	Potential for Occurrence		
Invertebrates					
Blennosperma andrenid bee Andrena blennospermatis	_/_/_1	Upland areas beside vernal pools supporting <i>Blennosperma</i> spp.	Would not occur because vernal pools and <i>Blennosperma</i> are absent.		
Opler's longhorn moth Adela oplerella	_/_/_1	Occurs in grasslands (usually serpentine) with stands of cream cups (<i>Platystemon californicus</i>) its larval host plant.	Absent because larval host plant, cream cups are absent.		
Marin blind harvestman Calicina diminua	_/_/_1	Beneath moist serpentine rocks in serpentine grassland	Serpentine soil habitat absent. Would not occur; only known from Mt. Burdell.		
Ubick's gnaphosid spider <i>Talanites ubicki</i>	_/_/_1	Beneath moist serpentine rocks in serpentine grassland	Serpentine soil habitat absent. Would not occur; only known from Mt. Burdell.		
Monarch butterfly winter aggregations Danaus plexippus	_/_/_2	Sheltered areas in groves of trees with openings within dense canopy cover and nearby water and nectar sources.	Not expected to occur because too far from coast and openings in tree canopy absent.		
Callippe silverspot Speyeria callippe callippe sonomensis	FE/-/-	Grassland supporting Johnny jump-up (<i>Viola pedunculata</i>).	Absent because larval host plant, Johnny jump-up is absent.		
Sonoma zerene fritillary Speyeria zerene sonomensis	_/_/_1	Grassland supporting Johnny jump-up (<i>Viola pedunculata</i>).	Absent because larval host plant, Johnny jump-up is absent.		
California freshwater shrimp Syncaris pacifica	FE/SE/-	Low-gradient, freshwater streams with high riparian cover.	Would not occur because freshwater habitat absent.		
Conservancy fairy shrimp Branchinecta conservatio	FE/-/-	Large vernal pools and vernal lakes.	Would not occur because large vernal pools and lakes absent.		
Vernal pool fairy shrimp Branchinecta lynchi	FT/-/-	Vernal pools.	Vernal pools absent; not known from the 9 USGS quadrangle area surrounding Hudeman Slough.		
Mimic tryonia Tryonia imitator	_/_/_1	Coastal lagoons, estuaries, salt marshes; permanently submerged areas with a wide range of salinity.	Could potentially be present in vegetation at the edge of Hudeman slough.		
Marin hesperian Vespericola marinensis	_/_/_1	Moist areas of scrub, alder woods, and mixed evergreen forests, in leaf litter around seeps, and along streams.	Absent because moist scrub habitat absent. Only known from Marin County.		

Species Status* (Federal/ State/CDFG		Habitat Requirements	Potential for Occurrence
Fish			
Steelhead Oncorhynchus mykiss irideus a) Central California coast DPS ³ b) Central Valley DPS	a) FT/-/- b) FT/-/-	Sloughs, rivers, and streams with deep pools and runs; for spawning, requires clean, silt-free gravel beds, with clear flowing water and shaded stream reaches.	Could potentially occur as juvenile and migrating adults in Hudeman Slough.
Coho salmon (central California coast ESU ³) Oncorhynchus kisutch	FE/SE/-	Coastal rivers and streams with cold water and deep pools and runs; for spawning, requires clean, silt-free gravel beds, with clear flowing water and shaded stream reaches. Spawning adults occur during winter high water.	Could potentially occur as juvenile and migrating adults in Hudeman Slough.
Chinook salmon Oncorhynchus tshawytscha a) Central Valley spring run ESU b) Sacramento River winter run ESU	a) FT/ST/– b) FE/SE/–	Spawn in streams and rivers with moderate flow and cobble-large gravel substrate.	Could potentially occur as juvenile and migrating adults in Hudeman Slough.
Green Sturgeon Acipenser medirostris	FT/–/CSC	Streams, rivers, and estuarine and marine habitats. Cobble substrate required for spawning.	Could potentially occur in Hudeman Slough in an occasional or transitory manner.
Tidewater goby Eucyclogobius newberryi	FE/–/CSC	Lower reaches of coastal streams, typically in freshwater estuaries behind seasonal barrier beaches. The open estuaries of relatively large streams/ rivers (e.g., Napa River) do not generally provide suitable habitat. This California endemic may be extirpated from the San Francisco Estuary.	Would not occur within sloughs of the San Francisco Bay Delta.
Delta smelt Hypomesis transpacificus	FT/-/CSC	Estuarine areas with low salinities (< 2 gm/L) and sloughs and channels	Could potentially occur in Hudeman Slough; young life stages occur in the Napa River. ⁴
Longfin Smelt Spirinchus thaleichthys	-/-/CSC	Open water of estuaries in middle and bottom of water column; also occurs in salt and fresh water; some are anadromous	Could potentially occur in Hudeman Slough.
Sacramento splittail Pogonichthys macrolepidotus	-/-/CSC	Slow moving water of rivers and sloughs. Flooded vegetation required for spawning and foraging of young.	Could potentially occur in Hudeman Slough. Project area supports spawning, rearing, and foraging habitat.
Amphibians and Reptiles			
California tiger salamander Ambystoma californiense	FT/CT/CSC	Seasonal ponds that remain until May or June within grassland where they estivate in rodent burrows or cracks in the soil	Would not be expected to occur in area that was former brackish marsh.
California red-legged frog Rana draytonii	FT/-/CSC	Ponds, streams, drainages and associated uplands; requires areas of deep, still, and/or slow-moving water for breeding.	Would not be expected to occur in area that was former brackish marsh.
Foothill yellow-legged frog <i>Rana boylii</i>	-/-/CSC	Partly shaded, shallow streams and riffles with a rocky substrate.	Would not be expected to occur in area that was former brackish marsh.

Species	Status* (Federal/ State/CDFG)	Habitat Requirements	Potential for Occurrence
Western pond turtle	_/_/CSC	Ponds, streams, drainages, and associated uplands.	Could potentially occur in Hudeman Slough.
Emys marmorata			
Birds			
Great egret Ardea albus Great blue heron Ardea herodias Snowy egret Egretta thula Black-crowned night heron	Nesting areas sensitive	Constructs nests in tall trees including eucalyptus	Roosts not observed and not known from the project site.
Nycticorax nycticorax White-tailed kite Elanus leucurus	_/_/CFP	Open grasslands, meadows, or marshes. Require trees or shrubs with a dense canopy for nesting and perching.	Could potentially nest on-site in the future; not known to currently nest on-site.
Swainson's hawk Buteo swainsoni	-/CT/-	Valley grasslands and agricultural fields. Tall trees required for nesting and perching.	Could potentially nest on-site in the future; not known to currently nest on-site.
California brown pelican Pelecanus occidentalis californicus	_/_/CFP	Nests on coastal islands of small to moderate size which afford immunity from attack by ground-dwelling predators.	May forage incidentally in Hudeman Slough, would not nest here.
California black rail Laterallus jamaicensis coturniculus	–/ST/CFP	Salt marshes bordering larger bays, also found in brackish and freshwater marshes.	Could potentially occur in the brackish marsh on the outboard side of the levee.
California clapper rail Rallus longirostris obsoletus	FE/SE/CFP	Tidal salt marshes with sloughs and substantial cordgrass (<i>Spartina</i> sp.) cover.	Could potentially occur in the brackish marsh on the outboard side of the levee.
Burrowing owl Athene cunicularia	-/-/CSC	Open habitats (e.g., grasslands, agricultural areas) with mammal burrows or other features (e.g., culverts, pipes, and debris piles) suitable for nesting and roosting.	Not observed and not expected to occur. Burrows not present.
Northern spotted owl Strix occidentalis caurina	FT/SCT/CSC	Mature conifer forest; mixed conifer and hardwood forests.	Would not occur. Forest habitat absent.
California least tern Sternula antillarum browni	FE/SE/CFP	Colonial breeder on bare or sparsely vegetated, flat substrates: sand beaches, alkali flats, landfills, or paved areas, at least 2 colonies occur on dikes or levees.	Not known to breed on levee at Hudeman Slough; breeding colonies distant, not likely to occur at Hudeman Slough.
Western snowy plover Charadrius alexandrines nivosus	FT/-/SSC	Sandy beaches, salt pond levees, and shores of large alkali lakes. Needs sandy, gravelly, or friable soils for nesting.	Habitat too vegetated on site. Could potentially nest on levee off site.
Salt marsh common yellowthroat Geothlypis trichas sinuosa	-/-/CSC	Salt, brackish, and freshwater marshes; and riparian woodlands. Nests on or near ground in low vegetation near water.	Could potentially occur in the bulrush of the brackish marsh.

Species Status* (Federal/ State/CDFG)		Habitat Requirements	Potential for Occurrence		
Tricolored blackbird –/–/CSC Agelaius tricolor		Protected nesting area consisting of cattails, tules, Himalayan blackberry, dense mustard, grain fields within a few kilometers of foraging area	Could potentially occur in the bulrush of the brackish marsh.		
San Pablo song sparrow Melospiza melodia samuelis	n Pablo song sparrow –/–/CSC Tidal and muted salt marshes on the fringes of San		Could potentially occur because suitable marsh habitat absent.		
Bank swallow <i>Riparia riparia</i>	_/_/CSC	Nests in vertical faces of stream or river banks or beach cliffs.	Nesting habitat absent, but could potentially forage over the project site.		
Black swift Cypseloides niger	_/_/CSC	Nests on cliff faces behind waterfalls.	Could forage over the site but would not nest on site.		
Mammals					
Townsend's big-eared bat Corynorhinus townsendii	-/-/CSC	Roosts primarily in caves and abandoned mines, occasionally in buildings, bridges, rock crevices, and hollow trees; forages in open woodlands and along woodland edges.	Potentially occurs in large blue gum if cavities present.		
Pallid bat Antrozous pallidus	_/_/CSC	Roosts in caves, tunnels, buildings, under bridges, and in tree hollows; forages over variety of habitats.	Potentially occurs in large blue gum if cavities present.		
Salt marsh harvest mouse Reithrodontomys raviventris	FE/SE/CFP	Tidal salt marshes of San Francisco Bay and its tributaries. Requires tall, dense pickleweed for cover.	Could potentially occur in the brackish marsh on the outboard side of the levee.		
Suisun shrew Sorex ornatus sinuosus	-/-/CSC	Dense low-lying cover and driftweed and other litter above the mean high tide line for nesting and foraging.	Could potentially occur in the brackish marsh on the outboard side of the levee.		
American badger <i>Taxidea taxus</i>	-/-/CSC	Open, dry habitats (e.g., grasslands) with friable soils.	Burrows and other sign not observed; Not expected to occur.		

*Status

FE = federally endangered

FT = federally threatened

- SE = State endangered
- ST = State threatened

SCT = State candidate threatened

CSC = California Species of Special Concern

CFP = California Fully Protected Species

Although not considered a California Species of Special Concern, monarch butterfly overwintering aggregations are rare and therefore considered sensitive

¹Special-status invertebrates are often not considered California species of special concern, but are addressed here because of their restricted distribution and/or threats to their habitat.

 2 Although monarch butterfly is not a special-status species, overwintering aggregations are rare and therefore considered sensitive by the CDFW

 3 DPS = Dependent population segment; ESU = evolutionarily significant unit

⁴ Merz, J. E., S. Hamilton, P. S. Bergman, and B. Cavallo. 2011. Spatial perspective for delta smelt: a summary of contemporary survey data. Calif. Fish and Game: 97(4):164-189.

Table D:	Special-status Plant Species Potentially Occurring in the Vicinity of the Hudeman Slough Project Site, Sonoma	
	County, California	

	Status*			
Species	(Federal/ State/RPR	Habitat Requirements	Blooming Period	Potential for Occurrence
Allium peninsulare var. franciscanum Franciscan onion	_/_/1B	Clay soils in grassland, often on serpentine. 100-300 meters.	May -June	Not expected to occur in disturbed former brackish marsh.
Amorpha californica var. napensis Napa false indigo	-/-/1B	Openings in broad-leafed upland forest, chaparral, cismontane woodland. 150–2,000 meters.	April–July	Not expected to occur in former brackish marsh. Not observed during surveys.
Amsinckia lunaris Bent-flowered fiddleneck	_/_/1B	Coastal bluff scrub, cismontane woodland, valley and foothill grassland. 50–500 meters.	March–June	Not expected to occur in former brackish marsh. Not observed during surveys.
Arctostaphylos canescens ssp. sonomensis Sonoma canescent manzanita	-/-/1B	Chaparral, often on serpentine. 180-1,700 meters.	February–April	Not expected to occur in former brackish marsh. Not observed during surveys.
Arctostaphylos montana ssp. montana Mt. Tamalpais manzanita	-/-/1B	Serpentine slopes in chaparral, valley and foothill grassland. 160–760 meters.	February–April	Not expected to occur in former brackish marsh. Not observed during surveys.
Astragalus tener var. tener Alkali milk-vetch	-/-/1B	Alkali playa, vernal pools, wet grasslands. 1– 170 meters.	March–April	Not expected to occur in former brackish marsh area that was graded and disturbed. Suitable wet areas absent.
Balsamorhiza macrolepis Big-scale balsamroot	_/_/1B	Open, rocky slopes, shallow soils in grassland, sometimes on serpentine. 90–1,555 meters.	March - June	Rocky soil habitat absent. Not observed during surveys.
Blennosperma bakeri Sonoma sunshine	FE/SE/1B	Vernal pools and swales. 10-110 meters.	March-May	Not expected to occur because vernal pools are absent. Not observed during surveys.
<i>Brodiaea leptandra</i> Narrow-anthered brodiaea	_/_/1B	Clearings and open areas next to or within chaparral. 110-915 meters.	May–June	Not expected to occur in former brackish marsh, habitat absent.
<i>California macrophylla</i> Round-leaf filaree	_/_/1B	Sparse cover in grassland, clay soils. 15-1200 meters.	March - May	Not expected to occur in former brackish marsh.
Ceanothus sonomensis Sonoma ceanothus	_/_/1B	Shallow sandy, volcanic or serpentine soil, chaparral. 210-800 meters.	February - April	Not expected to occur in former brackish marsh. Not observed during surveys.
<i>Centromadia</i> parryi ssp. <i>parryi</i> Pappose tarplant	_/_/1B	Vernally mesic, often alkaline sites. 2-420 meters.	May– October	Not expected to occur in former brackish marsh. Not observed during surveys.
<i>Chloropyron maritimum</i> ssp. <i>palustre</i> Point Reyes bird's-beak	_/_/1B	Coastal salt marsh with <i>Salicornia</i> , <i>Distichlis</i> , <i>Jaumea</i> , and/or <i>Frankenia</i> . 0–10 meters.	June–October	Unlikely to occur, was not observed during surveys.
Chloropyron mole ssp. molle Soft bird's-beak	FE/SR/1B	Coastal salt marsh with <i>Salicornia</i> , <i>Distichlis</i> , <i>Jaumea</i> , and/or <i>Frankenia</i> . 0–10 meters.	June–November	Unlikely to occur, was not observed during surveys.
Ceanothus sonomensis Sonoma spineflower	FE/SE/1B	Sandy, serpentine or volcanic soils. 210-800 meters.	February - April	Not expected to occur in former brackish marsh. Not observed during surveys.

	Status* (Federal/			
Species	State/RPR	Habitat Requirements	Blooming Period	Potential for Occurrence
Delphinium luteum Yellow larkspur	FE/SR/1B	North-facing rocky slopes in grassland, scrub, and chaparral. 1-100 meters.	March – May	Not expected to occur in former brackish marsh. Habitat absent. Not observed during surveys.
Downingia pusilla Dwarf downingia	-/-/1B	Vernal lake and pool margins. 1–445 meters.	March–May	Could potentially occur in the seasonal pond.
<i>Erigonum luteolum</i> var. <i>caninum</i> Tiburon buckwheat	-/-/1B	Serpentine soils in chaparral, coastal prairie, valley and foothill grassland. 10–500 meters.	June-September	Not expected to occur in former brackish marsh. Habitat absent. Not observed during surveys.
<i>Fritillaria liliacea</i> Fragrant fritillary	_/_/1B	Grassland, usually with clay soils, often serpentine. 3–410 meters.	February-April	Not expected to occur in former brackish marsh.
Hemizonia congesta ssp. congesta Seaside tarplant	-/-/1B	Coastal scrub, valley and foothill grassland. 25–365 meters.	April–October	Not expected to occur in former brackish marsh. Not observed during surveys.
Hesperolinon congestum Marin western flax	FT/ST/1B	Serpentinite in chaparral, valley and foothill grassland. 30–365 meters.	April–July	Not expected to occur in former brackish marsh. Serpentine habitat absent.
<i>Horkelia tenuiloba</i> Thin-lobed horkelia	-/-/1B	Mesic, sandy openings in coastal scrub, chaparral. 45–500 meters.	May–July	Not expected to occur in former brackish marsh. Habitat absent. Not observed during surveys.
Lasthenia conjugens Contra Costa goldfields	FE/-/1B	Vernal pools, swales, low depressions, in wet grassy areas. 1-470 meters.	March–June	Not expected to occur because the vernal pool - wet grassland habitat is absent.
<i>Lathyrus jepsonii</i> var. <i>jepsonii</i> Delta tule pea	_/_/1B	Tidal areas of brackish marsh.	May–September	Unlikely to occur because not observed during surveys.
<i>Limnanthes vinculans</i> Sebastopol meadowfoam	FE/SE/1B	Vernal pools, swales, and wet grasslands.15– 305 meters.	April– May	Not expected to occur because the vernal pool - wet grassland habitat is absent.
<i>Lupinus sericatus</i> Cobb Mountain lupine	-/-/1B	Open slopes of knobcone pine-oak woodland in gravelly soils, sometimes on serpentine.180- 1500 meters.	March-June	Not expected to occur in former brackish marsh.
<i>Navarretia leucocephala</i> ssp. <i>bakeri</i> Baker's navarretia	-/-/1B	Vernal pools, vernal lakes, swales with adobe or alkaline soils. 5–1,740 meters.	April–July	Not expected to occur in former brackish marsh. Habitat absent.
<i>Plagiobothrys mollis</i> var. <i>vestitus</i> Petaluma popcorn flower	-/-/1A	Wet sites in grassland, possibly margins of salt and brackish marshes. 10–50 meters.	June - July	Habitat absent inboard of levee. Not expected to occur outboard of levee because of dense vegetation and absence of grass.
<i>Sidalcea calycosa</i> ssp. <i>rhizomata</i> Point Reyes checkerbloom	_/_/1B	Marshes and swamps. 3–75 meters.	April-September	Unlikely to occur in brackish marsh. Not observed during survey.
Streptanthus glandulosus ssp. pulchellus Mount Tamalpais bristly jewel-flower	-/-/1B	Serpentine slopes in chaparral, valley and foothill grassland. 150–800 meters, usually in rocky areas with low plant cover.	May–July	Not expected to occur in former brackish marsh. Habitat absent.
Trifolium amoenum Showy Indian clover	FE/-/1B	Coastal bluff scrub, valley and foothill grassland (sometimes serpentinite). 5–560 meters.	April–June	Not expected to occur in former brackish marsh.

Species	Status* (Federal/ State/RPR	Habitat Requirements	Blooming Period	Potential for Occurrence
Trifolium hydrophyllum	_/_/1B	Vernal pools, wet alkaline sites. 0-300 meters	April–June	Could potentially occur in the seasonal
Saline clover				pond.
Viburnum ellipticum	_/_/1B	Scrub and Chaparral. 215-1,400 meters.	March–June	Not expected to occur in former brackish
Oval-leaved viburnum				marsh. Habitat absent.

* Status:

 $\overline{FE} = federally endangered$

FT = federally threatened

SE = State endangered

ST = State threatened

1A = Rare Plant Rank (RPR) 1A: plants presumed extinct.

 $1B = RPR \ 1B$: plants considered rare, threatened, or endangered in California and elsewhere.

2A = RPR 2A: plants presumed extinct in California but more common elsewhere.

2B = RPR 2B: plants considered rare, threatened, or endangered in California but more common elsewhere.

Several species of fish [steelhead (*Oncorhynchus mykiss irideus*), Coho salmon (*Oncorhynchus kisutch*), Chinook salmon (*Oncorhynchus tshawytscha*), green sturgeon (*Acipenser medirostris*), Delta smelt (*Hypomesus transpacificus*), longfin smelt (*Spirinchus thaleichthys*), and Sacramento splittail (*Pogonichthys macrolepidotus*)], including adults and juveniles, could either migrate through, occur seasonally, or spawn in Hudeman Slough depending on the species. Other aquatic species potentially present include mimic tryonia (*Tryonia imitator*), an aquatic snail, and western pond turtle (*Emys marmorata*).

Two special-status raptors, Swainson's hawk (*Buteo swainsoni*) and white-tailed kite (*Elanus leucurus*), as well as common raptors, could nest in the trees on the project site. A number of special-status birds could occur in the brackish marsh on the outboard side of the levee either year-round or during the breeding season. These species include: California clapper rail (now called Ridgeway's rail; *Rallus obsoletus*), California black rail (*Laterallus jamaicensis coturniculus*), salt marsh common yellowthroat (*Geothlypis trichas sinuosa*), tricolored blackbird (*Agelaius tricolor*), and San Pablo song sparrow (*Melospiza melodia samuelis*).

Two mammals, that are restricted to salt or brackish marshes and could potentially occur on site, include salt marsh harvest mouse (*Reithrodontomys raviventris*) and Suisun shrew (*Sorex ornatus sinuosus*).

A few special-status species of plants could also occur on the project site. However, a number of these species were not observed during surveys conducted at the project site and are not expected to be present on the project site, as shown in Table D. Two species that could occur in the project area include dwarf downingia (*Downingia pusilla*) and saline clover (*Trifolium hydrophyllum*), which could potentially occur in the seasonal pond in the middle of the parking lot.

Jurisdictional Waters. The brackish marsh on the outboard side of the levee is considered a jurisdictional wetland according to the criteria established by the U.S. Army Corps of Engineers (Corps). The seasonal pond is also likely a jurisdictional wetland, but has not been formally delineated or confirmed by the Corps.

Sensitive Natural Communities. CDFW tracks the occurrences of plant communities that are either known or believed to be of high priority for inventory in the CNDDB. Coastal brackish marsh, one such sensitive plant community, occurs on the project site. No other sensitive natural communities are present on the project site.

Discussion

a) Would the project have a substantial adverse effect, either directly or through habitat modifications, on any species identified as a candidate, sensitive, or special-status species in local or regional plans, policies, or regulations, or by the California Department of Fish and Game or U.S. Fish and Wildlife Service?

Less Than Significant With Mitigation Incorporated. The proposed project could have a potentially significant impact on several special-status species through habitat loss, disturbance associated with construction activities and habitat degradation. Aquatic species (e.g., special-status fish and the mimic tryonia) could be adversely affected by construction of the proposed boat ramp, including noise and vibration from installing piles and sediment entering Hudeman Slough. Impacts to juvenile Chinook salmon and Coho salmon could include direct habitat loss or degradation, water quality degradation, interference with foraging, reduction in food availability, and dredge-induced entrainment (the direct uptake of aquatic organisms by the suction field generated by the dredging equipment). Impacts to steelhead could include interference with migration, degradation of water quality, direct habitat loss or degradation, interference with foraging, and reduction in food availability. Sacramento splittail, Delta smelt, and longfin smelt could also be impacted due to dredge-induced entrainment. In addition, the clearing of vegetation beside the boat ramp, prior to demolition and replacement, could potentially affect other special-status species.

The new boat ramp and associated dock would be approximately 1.5 feet wider than the existing boat ramp and dock, resulting in the loss of approximately 72 square feet of brackish marsh vegetation. This vegetation type provides habitat for special-status birds and mammals that potentially occur on-site, including the salt marsh harvest mouse. The mimic tryonia could potentially occur in the small amount of vegetation (less than 20 square feet) that remains inundated.

As outlined in the project description, SCRP would install a vegetated swale from the shallow concrete spillway across the access road near the eastern boundary of the project site behind and around the proposed campsites to the northern project boundary, creating approximately 5,400 square feet of vegetated swale on the project site. The regulatory agencies would need to approve the mitigation strategy of using freshwater marsh species to replace impacts to approximately 72 square feet of brackish marsh during the permitting stages of this project. As part of the proposed project, SCRP would also remove approximately 1,147 square feet of perennial pepperweed from the project site.

Swainson's hawk and white-tailed kite may nest in the blue gum eucalyptus trees on the project site. Construction activity could potentially disrupt their nesting.

Implementation of the following mitigation measures would reduce potential impacts to special status species to less than significant:

<u>Mitigation Measure BIO-1</u>: Demolition and construction (including construction outboard of the levee [in the slough] for the boat ramp and dock and inboard of the levee for the campground, parking lot, and restroom) shall be timed to avoid the nesting period of the California clapper rail that extends from February 1 through the end of August. Construction between September 1 and January 31would prevent disruption of the breeding of California clapper rails and California black rails.

Construction within the slough shall not be conducted between December 1 and May 31 to avoid impacts to juvenile salmon and steelhead (Long-Term Management Strategy, 2014). Avoiding work during these times would largely protect Delta smelt, longfin smelt, and Sacramento splittail. Vegetation clearing and installation of the piles and dewatering for boat ramp construction shall only occur between September 1 and November 30 to avoid impacts to special-status fish (impacts could occur for construction beginning December 1). Once the construction area for the boat ramp has been dewatered, construction can continue on the boat ramp because effects to special-status fish would not occur. Construction would cease on January 31 for the nesting of California clapper rails.

Mitigation Measure BIO-2: A biologist familiar with the natural history and identification of salt marsh harvest mice, Suisun shrews, California clapper rails, and California black rails shall conduct a preconstruction survey immediately prior to the clearing of vegetation beside the boat ramp. The biologist shall also monitor vegetation removal activities. Vegetation shall be removed by cutting the above ground stems. Excavation solely to remove vegetation would not be necessary; vegetation removal would only occur as needed to facilitate construction survey or monitoring of vegetation removal, vegetation clearing activities shall cease and the biologist shall watch the animal(s) until they leave the work area. Vegetation clearing can continue once the animals have safely left the work area and are out of harm's way. A construction fence shall be installed to prevent any salt marsh harvest mice and Suisun shrews from entering the work area. The bottom of the fence shall be buried to prevent passage beneath the fence. The biologist shall monitor the installation of the construction fence.

<u>Mitigation Measure BIO-3</u>: A qualified professional biologist shall monitor construction activities associated with demolition of the boat launch and dock, installation of the piles, construction of the new boat launch and dock, and installation/maintenance of the construction fence. Monitoring shall occur on a daily basis but need not entail the entire day.

<u>Mitigation Measure BIO-4</u>: All construction personnel shall receive environmental training regarding the sensitive nature of the special-status species in the project area. This training will include a description of the species, comparison of the species to other similar species, life history, and a description of all project measures in place to protect the species. Crews shall also be informed to stop all work and notify their supervisor or the monitoring biologist if special-status species are observed within the project site.

<u>Mitigation Measure BIO-5</u>: Treated wood shall not be used for new dock pilings to prevent potentially toxic materials from leaching into the mud and water. The two guide piles will be made of pre-cast concrete, which is not expected to leach any toxic substances and is expected to have a longer useful life than wooden pilings, which would be subject to both physical and biological degradation over time.

<u>Mitigation Measure BIO-6</u>: If logistically feasible, a vibratory hammer shall be used to install the pilings to avoid unnecessary elevated noise levels in the project area.

<u>Mitigation Measure BIO-7</u>: Dredging and demolition of the boat ramp and associated dock shall be conducted at low tide to minimize project-related increases in turbidity.

Mitigation Measure BIO-8: To replace the loss of approximately 72 square feet of brackish marsh habitat for special-status species, perennial pepperweed (approximately 1,147 square feet) shall be removed from the project site. This removal may entail repeated application of an EPA-approved herbicide according to the manufacturer's specifications to avoid water quality and other impacts. In addition a "spot-spray" technique will be used to minimize drift to adjacent non-targeted species. The removal shall be monitored for 5 years to ensure adequate control of the pepperweed. If the native brackish marsh species are not reestablishing after one year, or at any time during the 5 year monitoring period, selected brackish marsh species shall either be planted or seeded into the area where perennial pepperweed was removed. Plugs may be harvested from adjacent areas of brackish marsh for the planting.

<u>Mitigation Measure BIO-9</u>: A temporary construction fence shall be installed around the seasonal pond during construction. Such fencing shall be positioned to prevent the entry of construction vehicles and the dumping of any debris or parking of any equipment on the seasonal pond. Implementation of this measure will protect both the saline clover and dwarf downingia (if they are present) from any potential impacts.

b) Would the project have a substantial adverse effect on any riparian habitat or other sensitive natural community identified in local or regional plans, policies, or regulations or by the California Department of Fish and Game or U.S. Fish and Wildlife Service?

Less Than Significant With Mitigation Incorporated. The proposed project would remove approximately 72 square feet of brackish marsh, a sensitive natural community identified by

CDFW. Mitigation Measure BIO-8 requires the removal of non-native perennial pepperweed (approximately 1,147 square feet), which would allow for the return of native brackish marsh species outboard of the levee. Implementation of Mitigation Measure BIO-8 would reduce impacts to brackish marsh habitat to less than significant.

Stinkwort, perennial pepperweed, and French broom, all non-native invasive species, occur on the project site. Grading has the potential to spread these invasive plant species beyond their current locations. These invasive species could potentially spread into sensitive brackish marsh, seasonal wetland, and other special status species habitat. These invasive species could potentially out-compete the native species present, resulting in a decline in the value/viability of sensitive vegetation or habitat of special-status species. Implementation of the mitigation measures below would reduce impacts associated with the spread of invasive species to less than significant.

<u>Mitigation Measure BIO-10</u>: SCRP shall remove non-native invasive species from areas disturbed by construction for 5 years. Invasive weed removal shall be conducted prior to seed set to minimize the spread of invasive weed seeds throughout the project site. Removal shall be by hand, herbicide or mechanical treatments.

<u>Mitigation Measure BIO-11:</u> If hay bale installation is necessary for erosion-control in the project area, only certified weed-free hay bales shall be used.

c) Would the project have a substantial adverse effect on federally-protected wetlands as defined by Section 404 of the Clean Water Act (including, but not limited to, marsh, vernal pool, coastal, etc.) through direct removal, filling, hydrological interruption, or other means?

Less Than Significant Impact. The proposed project would remove approximately 72 square feet of wetland vegetation by removal of a portion of the brackish marsh as described above. SCRP will mitigate this impact by establishing a vegetated swale in the northeastern portion of the project site, creating approximately 5,400 square feet of new wetland habitat on the project site. SCRP would also remove approximately 1,147 square feet of perennial pepperweed, a non-native invasive species, from the project site, thereby enhancing the existing salt marsh vegetation. By removing an invasive non-native species and allowing the salt marsh vegetation to thrive in its place, the impacts to wetlands would be less than significant.

d) Would the project interfere substantially with the movement of any native resident or migratory fish or wildlife species or with established native resident or migratory wildlife corridors, or impede the use of native wildlife nursery sites?

Less Than Significant Impact. The proposed project would not substantially interfere with wildlife movement or corridors. Construction activities would result in a temporary barrier to movement up and down Hudeman Slough of small animals, such as salt marsh harvest mice. However, this barrier would be temporary and these species would be able to move through Hudeman Slough along the opposite shoreline. Upon completion of construction, movement along Hudeman Slough would not be impeded. Implementation of Mitigation Measure BIO-1 would restrict the timing of the demolition and construction of the boat ramp to minimize effects on breeding birds and migrating fish. Impacts to migratory fish would be avoided by limiting the in-water work to periods when the fish are not likely to be present. Secondly, dewatering of the work area keeps fish from being in the work area and being exposed to the activities that could

impact them. Futher, the demolition of the existing dock and replacement of the boat launch ramp would not create a barrier to movement up and down the slough because fish can swim to another area along the shore, to the middle of the channel, or to the opposite shore. Therefore, the movements of these species would not be affected. This impact is less than significant.

e) Would the project conflict with any local policies or ordinances protecting biological resources, such as a tree preservation policy or ordinance?

No Impact. Protected trees in Sonoma County are subject to the County's Tree Protection Ordinance (Section 26-88-010(m) of the Sonoma County Code). Protected trees include: big leaf maple (*Acer macrophyllum*), black oak (*Quercus kelloggii*), blue oak (*Quercus douglasii*), coast live oak (*Quercus agrifolia*), interior live oak (*Quercus wislizenii*), madrone (*Arbutus menziesii*), oracle oak (*Quercus morehus*), Oregon oak *Quercus garryana*, redwood (*Sequoia sempervirens*), Valley oak (*Quercus lobata*), California bay (*Umbellularia California*) and their hybrids. No protected trees are located within the project site. Therefore, the proposed project would not conflict with any local policies or ordinances protecting biological resources.

f) Would the project conflict with the provisions of an adopted Habitat Conservation Plan, Natural Community Conservation Plan or other approved local, regional, or State habitat conservation plan?

No Impact. The proposed project would not conflict with the provisions of an adopted Habitat Conservation Plan, Natural Community Conservation Plan, or other approved local, regional, or state habitat conservation plan.

V. CULTURAL RESOURCES.

Would the project:	Potentially Significant Impact	Less Than Significant With Mitigation Incorporated	Less Than Significant Impact	No Impact
a) Cause a substantial adverse change in the significance of a historical resource as defined in §15064.5?		Х		
 b) Cause a substantial adverse change in the significance of an archaeological resource pursuant to §15064.5? 		Х		
c) Directly or indirectly destroy a unique paleontological resource or site or unique geologic feature?		Х		
 d) Disturb any human remains, including those interred outside of formal cemeteries? 		Х		

Affected Environment

A Cultural and Paleontological Resources Study (LSA Associates, Inc. 2014) was conducted for the proposed project site. The study consisted of background research and a field review. Because the Notice of Intent and document were distributed in Feb 2015, prior to the deadline of July 1, 2015, no AB52 consultation was required or conducted. The paleontological resources study consisted of a fossil locality search and a review of relevant geologic maps and literature.

Cultural Resources. LSA's study did not identify any cultural resources in or adjacent to the project site. Review of the U.S. Geological Survey's *Sears Point, Calif.*, topographic quadrangle dated 1951 (photorevised 1968) did not identify a boat launch in the project area. The boat launch facility constructed after 1968, is less than 50 years old, and is too recently constructed to be a historical resource for the purposes of CEQA.

The project site is mapped as sensitive for buried prehistoric archaeological deposits as it is situated in a geologic setting that has been shown to contain buried archaeological cultural resources. The eastern half of the project site is situated on native soils that may contain archaeological cultural resources. The western half of the project would be constructed on a man-made levee adjacent to Hudeman Slough and is therefore not archaeologically sensitive.

Paleontological Resources. The paleontological sensitivity of the project site was assessed by reviewing the State of California Geological Map (California Geological Survey 2010) and *Flatland Deposits – Their Geology and Engineering Properties and Their Importance to Comprehensive Planning* (Helley, E.J., K.R. LaJoie, W.E. Spangle, and M.L. Blair 1979). The geological map identifies the project site as consisting of Quaternary Epoch (2 million years ago to 11,800 years ago) sedimentary deposits. *Flatlands* identifies the project site as consisting of Holocene Epoch (11,800 years ago to present) Bay Mud. Holocene-aged deposits are too young to contain fossil resources and the project site is therefore not sensitive for fossil resources.

Discussion

a) Cause a substantial adverse change in the significance of a historical resource as defined in §15064.5?

Less Than Significant With Mitigation Incorporated. As described above, no cultural resources were identified in or adjacent to the project site. The western half of the project would be constructed on a man-made levee adjacent to Hudeman Slough and is therefore not archaeologically sensitive. Excavation in this area has a low likelihood of impacting previously intact archaeological deposits due to prior disturbance. However, the eastern half of the project site is situated on native soils that have a higher likelihood of containing previously undisturbed archaeological deposits. Such archaeological deposits, if intact, may qualify as historical resources under Public Resources Code (PRC) §21084.1 due to potential eligibility for inclusion in the California Register of Historical Resources (CRHR). If project construction encounters and disturbs archaeological deposits that qualify as historical resources, this would result in a material impairment of the deposits' ability to convey their significance (i.e., diminish their scientific data value) and result in a significant impact under *CEQA Guidelines* §15064.5(b).

Implementation of Mitigation Measure CULT-1, described below, would mitigate this potential impact to less than significant.

<u>Mitigation Measure CULT-1</u>: A qualified professional archaeologist shall monitor earth-disturbing activities within native soils and will have the authority to stop and redirect grading activities, to evaluate any cultural resources discovered on the property. The monitoring shall continue until work in native soils is complete or the monitoring archaeologist, based on field observations, is satisfied that there is no likelihood of encountering intact archaeological deposits.

If prehistoric or historic-period archaeological deposits are identified during the monitoring, or during construction in portions of the project site *not* being monitored, project-related impacts to such resources shall be avoided, if feasible. An attempt at impact avoidance shall be undertaken in consultation with the monitoring archaeologist, or an archaeologist shall be retained to provide recommendations if the discovery is made in the non-monitored portions of the project site. If avoidance is not feasible, the deposits shall be evaluated for their CRHR eligibility. If the deposits are not eligible, a determination shall be made as to whether they qualify as a "unique archaeological resource" under requirements and definitions of *CEQA Guidelines* §15064.5 (c) and PRC §21083.2.

If the evaluation determines that the deposit is neither a historical nor unique archaeological resource, the avoidance of potential impacts to the deposit is not necessary. If the deposit is eligible, impacts to the resource shall be mitigated. Mitigation may consist of excavating the archaeological deposit in accordance with a data recovery plan (see *CEQA Guidelines* §15126.4(b)(3)(C)) developed in consultation with descendant community representatives; recording the resource; preparing a report of findings; and accessioning recovered archaeological materials at an appropriate curation facility. Public educational outreach may also be appropriate. Upon completion of the evaluation and, if necessary, mitigation, the archaeologist shall prepare a draft report to document the methods and results of the investigation(s). The draft report shall be

submitted to the SCRP, the descendant community involved in the investigation(s), and the Northwest Information Center.

Mitigation Measure CULT-1 would mitigate this potential impact to a less-than-significant level by pursuing impact avoidance through monitoring to identify archaeological deposits prior to their disturbance or destruction. In the event that avoidance is not feasible, the actions described above would mitigate the impact to a sensitive resource by recovering, through documentation and excavation, the scientifically consequential data contained in the deposit that would otherwise be lost due to construction-related disturbance. Mitigation would be done in consultation with descendant communities that attach religious or cultural significance to the deposits. The utilization of the approach described in Mitigation Measure CULT-1 would offset the damage to the resource by the realization of its data potential, which justifies its CRHR eligibility, through scientific excavation and analysis.

b) Cause a substantial adverse change in the significance of an archaeological resource pursuant to §15064.5?

Less Than Significant With Mitigation Incorporated. As described above, the eastern half of the project site is mapped as sensitive for buried prehistoric archaeological deposits as it is situated in a geologic setting that has been shown to contain buried archaeological cultural resources. Such deposits, if intact, may qualify as historical resources under PRC §21084.1 due to potential eligibility for inclusion in the CRHR. If they so qualify, they shall be treated as historical resources consistent with *CEQA Guidelines* §15064.5(c)(1-2). If the deposits do not so qualify but do qualify as unique archaeological resources as defined in PRC §21083.2, then their disturbance by project construction would result in a material impairment of the deposits' ability to convey their significance (i.e., diminish their scientific data value) and result in a significant impact under *CEQA Guidelines* §15064.5(b). Implementation of Mitigation Measure CULT-1, described previously, would mitigate this potential impact to a less than significant level.

c) Directly or indirectly destroy a unique paleontological resource or site or unique geologic *feature?*

Less Than Significant With Mitigation Incorporated. As described above, no paleontological resources were identified in the project area and the geological deposits underlying the project area are not sensitive for paleontological resources. In the event that paleontological resources are encountered, implementation of Mitigation Measure CULT-2, described below, would mitigate this potential impact to a less than significant level.

<u>Mitigation Measure CULT-2</u>: Should paleontological resources be encountered during project subsurface construction activities, all earth-disturbing activities within 25 feet must stop and a qualified paleontologist contacted to assess the situation, consult with SCRP representatives, and make recommendations for the treatment of the discovery. If the find is determined to be significant, and project activities cannot avoid impacting the resource, the impact to the resource shall be mitigated in accordance with the recommendations of the consulting paleontologist. Mitigation may include monitoring, recording the fossil locality, data recovery and analysis, a final report, and accessioning the fossil material and technical report to a paleontological repository. Public educational outreach may also be appropriate. Upon completion of the assessment, a report

documenting methods, findings, and recommendations of the investigation shall be prepared and submitted to the SCRP, and, if paleontological materials are recovered, a paleontological repository, such as the University of California Museum of Paleontology.

Mitigation Measure CULT-2 would mitigate this potential impact to a less-than-significant level by incorporating impact avoidance through on-site evaluation by a qualified paleontologist. In the event that avoidance is not possible, the mitigation would treat the potential loss of a sensitive resource by recovering, through documentation and excavation, the scientifically consequential data represented by the fossil discovery that would otherwise be lost due to construction-related disturbance. In this way, the damage to the resource would be offset by the realization of its data potential

d) Disturb any human remains, including those interred outside of formal cemeteries?

Less Than Significant With Mitigation Incorporated. Due to the project site's sensitivity for buried archaeological cultural resources, the project site is considered sensitive for the potential occurrence of Native American burials. For descendant communities, such burials represent a physical, tangible connection to their ancestors and are, therefore, imbued with a traditional cultural significance. Accordingly should such burials be present in the project site and be discovered after project construction commences, such an encounter could disturb the sanctity and physical integrity of graves and any potential items of cultural patrimony resulting in a significant impact under CEQA. Implementation of the following mitigation measure would ensure that potential impacts to human remains, should they be encountered, would be reduced to a less than significant level.

Mitigation Measure CULT-3: If human remains are encountered during project construction, work within 25 feet of the discovered remains must stop and the Sonoma County Coroner notified immediately. At the same time, SCRP and the archaeologist who served as monitor or consulting archaeologist shall be contacted to assess the situation, in consultation with the descendant community, as well as the Coroner's representative. Project personnel shall not collect or move any human remains and associated materials. If the human remains are of Native American origin, the Coroner shall notify the Native American Heritage Commission within 24 hours of this identification so that a "Most Likely Descendant" (MLD) can be designated, who will likely inspect the site and provide recommendations for the proper treatment of the remains and associated grave goods. Upon completion of the assessment, the archaeologist shall prepare a report documenting the investigation's methods and results, and provide recommendations for the treatment of the human remains and any associated cultural materials, as appropriate and in coordination with the recommendations of the MLD. The draft report shall be submitted to the SCRP, the descendant community involved in the treatment of the resources, and the Northwest Information Center.

VI. GEOLOGY AND SOILS.

Would the project:	Potentially Significant Impact	Less Than Significant With Mitigation Incorporated	Less Than Significant Impact	No Impact
a) Expose people or structures to potential substantial adverse effects, including the risk of loss, injury, or death involving:				
 Rupture of a known earthquake fault, as delineated on the most recent Alquist-Priolo Earthquake Fault Zoning Map issued by the State Geologist for the area or based on other substantial evidence of a known fault? Refer to Division of Mines and Geology Special Publication 42. 				X
ii) Strong seismic ground shaking?			Х	
iii) Seismic-related ground failure, including liquefaction?			X	
iv) Landslides?			X	
b) Result in substantial soil erosion or the loss of topsoil?			x	
c) Be located on a geologic unit or soil that is unstable, or that would become unstable as a result of the project, and potentially result in on- or off-site landslide, lateral spreading, subsidence, liquefaction or collapse?			x	
 d) Be located on expansive soil, as defined in Table 18-1-B of the Uniform Building Code (1994), creating substantial risks to life or property? 			X	
e) Have soils incapable of adequately supporting the use of septic tanks or alternative waste water disposal systems where sewers are not available for the disposal of waste water?			X	

Affected Environment

The project site is located in southern Sonoma County in the Sonoma Valley. The Sonoma Valley runs north-south between the Sonoma Mountains on the west and the taller Mayacamas Mountains to the east. The San Pablo Bay and associated wetlands bound the County to the south. The Pacific Ocean forms the western county boundary, including an interesting assemblage of steep hills, marine terraces, beaches, and offshore sea stacks.

The San Andreas Fault trends along the western margin of the County. In addition to the San Andreas Fault, the Healdsburg, Rodgers Creek, and Mayacamas faults are located within the County and are all considered active faults. The project site is not located within a State-designated Alquist-Priolo Earthquake Fault Zone (California Department of Conservation 1983).

Soil types in the project area include Reyes silty clay, 0 to 2 percent slopes (RmA) and Water (National Resources Conservation Service 2013). The Reyes series consists of poorly drained silty clays that have formed in mixed bay and stream alluvium. These soils are located in salt water marshes adjacent to bodies of seawater, mainly in the southeastern part of the County near San Pablo Bay. Reyes soils are used mainly for oat hay and dry land pasture. Permeability is slow and runoff is very slow to ponded and the erosion hazard is negligible to slight (United States Department of Agriculture, Forest Service and Soil Conservation Service, 1972).

Discussion

- a) Expose people or structures to potential substantial adverse effects, including the risk of loss, injury, or death involving:
 - *i)* Rupture of a known earthquake fault, as delineated on the most recent Alquist-Priolo Earthquake Fault Zoning Map issued by the State Geologist for the area or based on other substantial evidence of a known fault? Refer to Division of Mines and Geology Special Publication 42.

No Impact. Surface rupture occurs when the ground surface is broken due to fault movement during an earthquake. The location of surface rupture generally can be assumed to be along an active or potentially active major fault trace. The site is not located within a currently designated Alquist-Priolo Earthquake Fault Zone; the potential for fault rupture at the site is low. Therefore, the proposed project would not expose people or structures to potential substantial adverse effects, including the risk of loss, injury, or death involving the rupture of a known earthquake fault.

ii) Strong seismic ground shaking?

Less Than Significant Impact. The project site and the entire San Francisco Bay Area is in a seismically active region subject to strong seismic ground shaking. Ground shaking is a general term referring to all aspects of motion of the earth's surface resulting from an earthquake, and is normally the major cause of damage in seismic events. The extent of ground-shaking is controlled by the magnitude and intensity of the earthquake, distance from the epicenter, and local geologic conditions. As described above, the major active faults in the County that could cause ground shaking at the project site include the San Andreas Fault, Healdsburg, Rodgers Creek, and Mayacamas faults.

The most significant adverse impact associated with strong seismic shaking is potential damage to structures and improvements. Predicting seismic events is not possible, nor is providing mitigation that can entirely reduce the potential for injury and damage that can occur during a seismic event. However, using accepted geotechnical evaluation techniques and appropriate engineering practices, potential injury and damage can be diminished, thereby exposing fewer people and less property to the effects of a major damaging earthquake. No habitable structures would be constructed as part of the proposed project; however, implementation of proposed improvements could increase the use of the project site. The proposed project would be designed and constructed consistent with the most current earthquake resistance standards for Seismic Zone 4 in the California Building Code (CBC), which includes specifications for site preparation, such as compaction requirements for foundations. Compliance with these provisions would reduce impacts associated with groundshaking to a less than significant level.

iii) Seismic-related ground failure, including liquefaction?

Less Than Significant Impact. Liquefaction is the transformation of saturated, loose, finegrained sediment to a fluid-like state because of earthquake shaking or other rapid loading. Soils most susceptible to liquefaction are loose to medium dense, saturated sands, silty sands, sandy silts, non-plastic silts and gravels with poor drainage, or those capped by or containing seams of impermeable sediment. The project site is located in an area with liquefaction potential considered to be high (Sonoma County 2008). As described above, no habitable structures would be constructed as part of the proposed project; however, proposed improvements (e.g., boat launch ramp, restrooms) could be at risk from seismic-related ground failure. The proposed project would be designed and constructed consistent with the most current earthquake resistance standards for Seismic Zone 4 in the California Building Code (CBC), which includes specifications for site preparation, such as compaction requirements for foundations. Compliance with these provisions would reduce impacts associated with liquefaction to a less than significant level.

iv) Landslides?

Less Than Significant Impact. The proposed project is located on gently sloping terrain and according to the Figure 8.11, Landslide Hazard Areas in the Sonoma County Hazard Mitigation Plan (2016), the potential for landslide on the project site is low. Therefore, the proposed project would not expose people or structures to potential substantial adverse effects from landslides. This impact would be less than significant and no mitigation is required.

b) Result in substantial soil erosion or the loss of topsoil?

Less Than Significant Impact. As described above, the erosion potential of the soils at the project site is low. However, construction activities have the potential to disrupt soil and cause erosion. Construction specifications require the preparation of a Stormwater Pollution and Prevention Plan (SWPPP) prior to any ground disturbance activities as required by the National Pollutant Discharge Elimination System (NPDES) General Permit (GP) for Construction (Order 2009-009-DWQ). The SWPPP will provide the details of the erosion control measures to be applied on the project site during the construction period, including Best Management Practices (BMPs) for erosion control that are recognized by the Regional Water Quality Control Board (RWQCB). Implementation of a SWPPP would reduce potential impacts to soil erosion or the loss of topsoil to a less than significant level.

c) Be located on a geologic unit or soil that is unstable, or that would become unstable as a result of the project, and potentially result in on- or off-site landslide, lateral spreading, subsidence, liquefaction or collapse?

Less Than Significant Impact. As described above, the potential for hazard from landslide is low, but the potential for liquefaction is high. Therefore, the potential for liquefaction induced lateral spreading is also high. The project site is not located on Karst formations and has not been subjected to mining activities; thus, the risk of subsidence or collapse is expected to be low. The proposed project would be designed and constructed with adequate foundations and bedding in accordance with the CBC and standard engineering practices to address the possible effects of unstable soils. No significant geologic hazards to the proposed project from landslide, lateral spreading, subsidence, liquefaction, or collapse would occur. This impact would be less than significant.

d) Be located on expansive soil, as defined in Table 18-1-B of the Uniform Building Code (1994), creating substantial risks to life or property?

Less Than Significant Impact. Expansion and contraction of volume can occur when expansive soils undergo alternating cycles of wetting (swelling) and drying (shrinking). During these cycles, the volume of the soil changes markedly. Expansive soils are common throughout California and can cause damage to foundations and slabs unless properly treated during construction. Reyes silty clay is highly expansive. Standard construction methods would be employed including appropriate selection of backfill materials that do not exhibit expansive behavior. Therefore, impacts associated with expansive soils would be less than significant.

e) Have soils incapable of adequately supporting the use of septic tanks or alternative waste water disposal systems where sewers are not available for the disposal of waste water?

Less Than Significant Impact. A new restroom facility would be constructed as part of the proposed project. The restroom foundation would consist of a cast-in-place concrete retaining wall system with a cast-in-place floor. Two (2) septic tanks would be installed as part of the foundation work. However, the proposed restroom would consist of a pump-out unit with holding tanks. The tanks would be located above ground and contained below the restroom in a vault with access doors on the downhill side. Therefore, the proposed septic tanks would not encounter site soils and the proposed project would not result in impacts to soils associated with the use of such wastewater treatment systems. This impact would be less than significant.

VII. GREENHOUSE GAS EMISSIONS.

Would the project:	Potentially Significant Impact	Less Than Significant With Mitigation Incorporated	Less Than Significant Impact	No Impact
a) Generate greenhouse gas emissions, either directly or indirectly, that may have a significant impact on the environment, based on any applicable threshold of significance?			Х	
 b) Conflict with any applicable plan, policy or regulation of an agency adopted for the purpose of reducing the emissions of greenhouse gases? 				х

Affected Environment

The project is within the Bay Area Air Quality Management District (BAAQMD), and thresholds for air quality and greenhouse gas emission evaluations are based on BAAQMD standards.

Unlike emissions of criteria and toxic air pollutants, which have local or regional impacts, emissions of greenhouse gases (GHGs) that contribute to global climate change have a broader global impact. Global climate change is a process whereby GHGs accumulating in the atmosphere contribute to an increase in the temperature of the earth's atmosphere. The principal GHGs contributing to global climate change are carbon dioxide (CO_2), methane (CH_4), nitrous oxide (N_2O), and fluorinated compounds. These gases allow visible and ultraviolet light from the sun to pass through the atmosphere, but they prevent heat from escaping back out into space. Among the potential implications of global climate change are rising sea levels, and adverse impacts to water supply, water quality, agriculture, forestry, and habitats. In addition, global warming may increase electricity demand for cooling, decrease the availability of hydroelectric power, and affect regional air quality and public health. Like most criteria and toxic air pollutants, much of the GHG production comes from motor vehicles. GHG emissions can be reduced to some degree by improved coordination of land use and transportation planning on the city, county and subregional level, and other measures to reduce automobile use. Energy conservation measures can also contribute to reductions in GHG emissions.

The *BAAQMD CEQA Guidelines*, recommend that all GHG emissions from a project be estimated, including a project's direct and indirect GHG emissions from operations.

The BAAQMD does not have an adopted Threshold of Significance for construction-related GHG emissions. However, BAAQMD recommends that the Lead Agency quantify and disclose GHG emissions that would occur during construction, and make a determination on the significance of these construction generated GHG emission impacts in relation to meeting AB 32 GHG reduction goals. The Lead Agency is encouraged to incorporate best management practices, such as recycling at least 50 percent of construction waste or demolition materials, to reduce GHG emissions during construction, as applicable.

GHG emissions associated with implementation of the proposed project would occur over the shortterm from construction activities, consisting primarily of emissions from equipment exhaust. Longterm GHG emission associated with the park would be associated with vehicle trips traveling to and from the project site. The primary existing sources of human-caused GHGs in the project area are vehicle emissions.

Discussion

a) Generate greenhouse gas emissions, either directly or indirectly, that may have a significant impact on the environment, based on any applicable threshold of significance?

Less Than Significant Impact. The project would have a less than significant impact on GHG emissions because the project would generate an insignificant amount of GHG emissions during operation and construction, below the GHG operational threshold of 1,100 metric tons (MT) of CO_2e per year as recommended by the BAAQMD (BAAQMD 2017).

Short-Term GHG Emissions. Construction would produce combustion emissions from various sources. During demolition, site preparation and construction of the project, GHGs would be emitted through the operation of construction equipment and from worker and builder supply vendor vehicles, each of which typically use fossil-based fuels to operate. The combustion of fossil-based fuels creates GHGs such as carbon dioxide (CO₂), methane (CH₄), and nitrous oxide (N₂O). Furthermore, CH₄ is emitted during the fueling of heavy equipment. Exhaust emissions from on-site construction activities would vary daily as construction activity levels change. As described in Section IIb., the proposed project would require the operation of approximately 2-3 pieces of equipment at any given time during the construction period. At approximately 3.5 acres, the proposed project is well below the screening criteria for any land use type and would therefore, not exceed the BAAQMD's screening criteria and would not have a significant impact related to construction emissions.

Long-Term GHG Emissions. The proposed project would involve replacement and improvement of an existing boat launch facility. Long-term operation of the proposed project would generate GHG emissions from area and mobile sources, and indirect emissions from sources associated with energy consumption. Mobile-source emitters of GHGs would include project-generated vehicle trips, including cars/trailers and motorized boats, associated with visitor trips to the project site. Area-source emissions would be associated with activities such as maintenance of facilities on the project site, and other sources.

Although the proposed project would not increase the number of parking spaces or expand the footprint of the facility, proposed improvements may draw more people to use the boat launch facility for non-motorized and small (less than 24-foot) motorized boating activities, camping, hunting/fishing. However, the number of new vehicle trips, including cars/trailers and motorized boats, that would access the site is anticipated to be fairly small.

The BAAQMD operational GHG screening size for a city park¹ is 600 acres. As described in the BAAQMD CEQA Guidelines (BAAQMD 2017), projects below the applicable screening criteria would not exceed the 1,100 MT of CO₂e per year GHG threshold of significance for projects other than permitted stationary sources. The proposed project is approximately 3 acres and is well below this screening level. Therefore, the proposed project would not cause a long-term increase in GHG emissions.

¹ "City Park" is the only recreational facility included in the list of operational-related criteria air pollutant and precursor screening level sizes.

P:\SOG1401 Sonoma County Parks On-Call\Hudeman Update\Hudeman_Final Draft IS_MND_120417.docx (12/04/17)

b) Conflict with any applicable plan, policy or regulation of an agency adopted for the purpose of reducing the emissions of greenhouse gases?

No Impact. The California Climate Action Team and the California Air Resources Board (ARB) have developed several reports to achieve the State's GHG targets that rely on voluntary actions of California businesses, local government and community groups, and State incentive and regulatory programs. The ARB released the First Update to the Climate Change Scoping Plan. The report identifies strategies to reduce California's emissions to the levels proposed in Executive Order S-3-05 and AB 32. ARB released a second update to the Scoping Plan, the Draft 2017 Scoping Plan, to reflect the target of 40 percent below 1990 levels by 2030, as set by Executive Order B-30-15 and codified by SB 32. The adopted Scoping Plan includes proposed GHG reductions from direct regulations, alternative compliance mechanisms, monetary and nonmonetary incentives, voluntary actions, and market-based mechanisms such as cap-and-trade systems.

The Draft Sonoma County Regional Climate Action Plan (CAP), identifies near-term actions to achieve a 2050 goal of reducing greenhouse gas emissions to 80 percent below 1990 levels. The CAP goals and actions relate to building energy, transportation and land use, solid waste, water and wastewater, livestock and fertilizer, and advanced climate initiatives.

As indicated above, the project would not generate significant operational GHG emissions associated with increase vehicle trips to the project site and would not generate significant construction greenhouse gas emissions due to the limited construction duration. The proposed project would generate an insignificant amount of GHG emissions during operation and construction, below the GHG operational threshold of 1,100 metric tons (MT) of CO₂e per year as recommended by BAAQMD (BAAQMD 2017).Therefore, the proposed project would be consistent with all the applicable local plans, policies and regulations and would not conflict with the provisions of AB 32, the applicable air quality plan, or any other State or regional plan, policy or regulation of an agency adopted for the purpose of reducing greenhouse gas emissions.

VIII. HAZARDS.

W	ould the project:	Potentially Significant Impact	Less Than Significant With Mitigation Incorporated	Less Than Significant Impact	No Impact
a)	Create a significant hazard to the public or the environment through the routine transport, use, or disposal of hazardous materials?			Х	
b)	Create a significant hazard to the public or the environment through reasonably foreseeable upset and accident conditions involving the release of hazardous materials into the environment?			Х	
c)	Emit hazardous emissions or handle hazardous or acutely hazardous materials, substances, or waste within 1/4 mile of an existing or proposed school?				Х
d)	Be located on a site which is included on a list of hazardous materials sites compiled pursuant to Government Code Section 65962.5 and, as a result, would it create a significant hazard to the public or the environment?				Х
e)	For a project located within an airport land use plan or, where such a plan has not been adopted, within 2 miles of a public airport or public use airport, would the project result in a safety hazard for people residing or working in the project area?				Х
f)	For a project located within the vicinity of a private airstrip, would the project result in a safety hazard for people residing or working in the project area?				Х
g)	Impair implementation of or physically interfere with an adopted emergency response plan or emergency evacuation plan?				Х
h)	Expose people or structures to a significant risk of loss, injury or death involving wildland fires, including where wildlands are adjacent to urbanized areas or where residences are intermixed with wildlands?				Х

Affected Environment

Land uses in the project area include undeveloped, rural land, a model airplane facility and the existing boat launch facility. No known hazardous materials are present on the project site.

The project site is not on a state-listed hazardous materials clean-up site. According to the California State Water Resources Control Board (SWRCB) Geotracker website (State Water Resources Control Board 2014), no state-listed hazardous materials clean-up sites are located within 1,000 feet of the project site. According to the California Department of Toxic Substances Control (DTSC) EnviroStor website (Department of Toxic Substances Control 2007), there are no listed hazardous sites within 1,000 feet of the project site.

Discussion

a) Create a significant hazard to the public or the environment through the routine transport, use, or disposal of hazardous materials?

Less Than Significant Impact. The proposed project would replace and improve an existing boat launch facility. No known hazardous materials currently occur on the project site and operation of the proposed project would not require the routine use of hazardous materials. After project construction, no routine transport or disposal of hazardous materials would be associated with the proposed project.

The only known hazardous materials associated with the project would be gas and diesel fuel which are typically be used by construction vehicles, Best Management Practices (BMPs) would be utilized to ensure that no construction-related fuel hazards occur. Use, storage, transport and disposal of hazardous materials (including any hazardous wastes) during construction activities would be performed in accordance with existing local, state, and federal hazardous materials regulations. Therefore, implementation of the proposed project would not create a significant hazard to the public or the environment through the routine transport, use, or disposal of hazardous materials. This impact is considered less than significant.

b) Create a significant hazard to the public or the environment through reasonably foreseeable upset and accident conditions involving the release of hazardous materials into the environment?

Less Than Significant Impact. As described in Section VII(a) above, operation of the project would not require routine use of hazardous materials; therefore, no hazards or hazardous materials impacts related to long term operation of the project are anticipated. Construction activities would include the use of limited quantities of ordinary equipment fuels and fluids. However, these materials would not be used in sufficient quantities to pose a threat to human or environmental health. Such materials would be kept at construction staging areas, and would be secured when not in use. In the unlikely event of a spill, fuels would be controlled and disposed of in accordance with applicable regulations. Therefore, development of the proposed project would not create a significant hazard to the public or environment. This impact is considered less than significant.

c) Emit hazardous emissions or handle hazardous or acutely hazardous materials, substances, or waste within 1/4 mile of an existing or proposed school?

No Impact. The project site is not located within ¹/₄ mile of an existing or proposed school. Therefore, the proposed project would not emit hazardous emissions or handle hazardous or acutely hazardous materials, substances, or waste within ¹/₄ mile of an existing or proposed school.

d) Be located on a site which is included on a list of hazardous materials sites compiled pursuant to Government Code Section 65962.5 and, as a result, would it create a significant hazard to the public or the environment?

No Impact. The project site is not included on the list of hazardous materials sites compiled pursuant to Government Code Section 65962.5.

e) For a project located within an airport land use plan or, where such a plan has not been adopted, within 2 miles of a public airport or public use airport, would the project result in a safety hazard for people residing or working in the project area?

No Impact. The project site is not located within an airport land use plan, or within two miles of a public airport or public use airport. The closest airports to the project site are the Sonoma Valley Airport, approximately 5 miles northwest and Sonoma Skypark, approximately 6 miles north. Therefore, the proposed project would not result in a safety hazard for people residing or working in the project area.

f) For a project located within the vicinity of a private airstrip, would the project result in a safety hazard for people residing or working in the project area?

No Impact. The project site is not in the vicinity of a private airstrip. Therefore, implementation of the proposed project would not expose persons to airport-related hazards.

g) Impair implementation of or physically interfere with an adopted emergency response plan or emergency evacuation plan?

No Impact. The proposed project would replace/improve an existing recreational facility, located in an isolated, rural area. It is not located along an identified evacuation route, nor would it affect local roadways. The proposed project would not interfere with an adopted emergency response plan or emergency evacuation plan.

h) Expose people or structures to a significant risk of loss, injury or death involving wildland fires, including where wildlands are adjacent to urbanized areas or where residences are intermixed with wildlands?

No Impact. According to Figure PS-1g, Wildland Fire Hazard Areas, in the Sonoma County General Plan 2020 (2008, as amended 2016), the project site is located in an area of low wildland fire threat. Implementation of the proposed project would not change the degree of exposure to wildfires, because no new housing or businesses would be constructed. Therefore, the proposed project would not expose people or structures to a significant risk of loss, injury or death involving wildland fires.

IX. HYDROLOGY AND WATER QUALITY.

Wo	ould the project:	Potentially Significant Impact	Less Than Significant With Mitigation Incorporated	Less Than Significant Impact	No Impact
a)	Violate any water quality standards or waste discharge requirements?			Х	
b)	Substantially deplete groundwater supplies or interfere substantially with groundwater recharge such that there would be a net deficit in aquifer volume or a lowering of the local groundwater table level (e.g., the production rate of pre-existing nearby wells would drop to a level which would not support existing land uses or planned uses for which permits have been granted)?			Х	
c)	Substantially alter the existing drainage pattern of the site or area, including through the alteration of the course of a stream or river, in a manner which would result in substantial erosion or siltation on- or off-site?			Х	
d)	Substantially alter the existing drainage pattern of the site or area, including through the alteration of the course of a stream or river, or substantially increase the rate or amount of surface runoff in a manner which would result in flooding on- or off-site?			Х	
e)	Create or contribute runoff water which would exceed the capacity of existing or planned stormwater drainage systems or provide substantial additional sources of polluted runoff?			Х	
f)	Otherwise substantially degrade water quality?			Х	
g)	Place housing within a 100-year flood hazard area as mapped on a federal Flood Hazard Boundary or Flood Insurance Rate Map or other flood hazard delineation map?			Х	
h)	Place within a 100-year flood hazard area structures which would impede or redirect flood flows?			Х	
i)	Expose people or structures to a significant risk of loss, injury or death involving flooding, including flooding of as a result of the failure of a levee or dam?			Х	
j)	Inundation by seiche, tsunami, or mudflow?			Х	

Affected Environment

The project site is located in southern Sonoma County within the Sonoma Creek watershed, which covers 170 square miles. This watershed is tidally influenced with headwaters in the foothills of the Sonoma Mountains and coast range and flow to wide marshlands that interact with the San Pablo Bay. Major creeks and tributaries in the Sonoma Creek watershed include: Tolay Creek, Schell Creek, Fowler Creek, Arroyo Seco, Yulupa Creek, Graham Creek, Mill Creek, Wilson Creek, Agua Caliente Creek, Calabazas Creek, Nathanson Creek, Dowdall Creek, Carriger Creek, Felder Creek, Asbury Creek, and Bear Creek. The project site is located on Hudeman Slough, part of a large complex of marshes and sloughs that straddles the southernmost area of Sonoma and Napa Counties.

According to the Federal Emergency Management Agency (FEMA) Flood Insurance Rate Map (Federal Emergency Management Agency 2008), a portion of the project site is located within the

100-year floodplain (i.e., an area in which there is a one percent change per annum of a one hundredyear storm event). This area is designated as Zone AE, areas for which the base flood elevation (water surface elevation of 1 percent annual chance flood) has been determined. The remainder of the project site is located in an area for which a Flood Insurance Rate Map has not been printed (Federal Emergency Management Agency Flood Map Service Center website). Areas of Sonoma County would be subject to flooding associated with potential failure of dams located throughout the County. However, the project site is located outside the dam inundation area for all three of these dams (Sonoma County 2008, as amended 2016).

The San Francisco Bay Regional Water Quality Control Board (RWQCB) has classified Sonoma Creek watershed as an impaired water body due to sedimentation, nutrients, and pathogens. Other watershed management issues include flooding, stream bank erosion, riparian and fisheries habitat enhancement, and the effect of water diversions and groundwater pumping for vineyard irrigation on summer flow in creeks.

Water quality is regulated by the US Environmental Protection Agency's National Pollution Discharge Elimination System (NPDES), which controls the discharge of pollutants to water bodies from point and non-point sources. In the Bay Area, this federal regulatory program is administered by RWQCB, which was expanded in 1990 to include permitting of stormwater discharges from storm sewer systems, industrial activities and construction sites that disturb more than 1 acre. The RWQCB permit for local construction sites like the project requires that individual landowners bear the responsibility for compliance.

The general NPDES stormwater permits for general industrial and construction activities require an applicant to file a public notice of intent (NOI) with the applicable RWQCB to discharge stormwater and prepare and implement a storm water pollution and prevention plan (SWPPP). The SWPPP includes a site map, description of stormwater discharge activities, and best management practices that would be employed to prevent water pollution. The SWPPP for general construction activity permits must describe Best Management Practices (BMPs) that would be used to control soil erosion and discharges of other construction-related pollutants that could contaminate nearby water resources.

The Sonoma Valley Groundwater Subbasin is located in the southeastern corner of Sonoma County. The subbasin, extending over an area of 70 square miles, is composed of late Tertiary to Quaternary age volcanic rocks and continental sedimentary deposits. Water-bearing units in the subbasin include Sonoma Volcanics, the Glen Ellen Formation, the Huichica Formation, and alluvium. The heart of the subbasin, along the alluvial plain of Sonoma Creek and the lower mud flats, is classified as a Class I groundwater area. The SCWA and the USGS are conducting a four-year study to characterize groundwater conditions within this subbasin.

According to the Environmental Impact Report prepared for the Draft Sonoma County Regional CAP, central western California, including Sonoma County is expected to experience a sea level rise of 8.7-12.7 centimeters by 2020-2050, and 19.2-40.9 centimeters by 2070-2090. However, the effects of sea level rise would not be exacerbated by implementation of the proposed project, which is replacing and improving an existing boat launch facility. Therefore, this issue is not discussed further below.

Discussion

a) Violate any water quality standards or waste discharge requirements?

Less Than Significant Impact. Construction of the proposed project would result in a small net increase in the amount of impervious surface area and an associated increase in the rate and volume of stormwater runoff. The proposed project would be required to comply with Sonoma County regulations related to stormwater runoff, including implementation of post-construction stormwater management and the requirements of the Phase II General Municipal Separate Storm Sewer System (MS4) permit (Order No. 2013-0001), which covers the unincorporated areas near the cities of Petaluma and Sonoma. Compliance with these regulations would ensure that long-term operation of the proposed project would have a less than significant impact on water quality.

Disturbance during construction would result in erosion and associated discharge of additional sediment and/or other pollutants. The National Pollutant Discharge Elimination System General Permit (GP) for Construction (Order 2009-009-DWQ) requires construction sites over one acre that do not qualify for a waiver to prepare and implement a Stormwater Pollution Prevention Plan (SWPPP). The SWPPP shall incorporate Best Management Practices (BMPs) to control sedimentation and runoff. These measures would be consistent with the application for a stormwater permit from the RWQCB. BMPs could include, but are not limited to temporary soil stabilization measures (e.g., mulching, seeding, installing silt fencing or straw bale barriers); storing materials and equipment to ensure that spills or leaks cannot enter the storm drain system or storm water; and using filtering mechanisms at drop inlets to prevent contaminants from entering storm drains.

Compliance with the NPDES Permit is mandated by State and federal laws and new construction projects are required to comply with storm water general permits. Consistent with the GP, the SWPPP shall adhere to the following requirements:

- The SWPPP shall include measures to avoid creating contaminants, minimize the release of contaminants, and water quality control measures to minimize contaminants from entering surface water or percolating into the ground during and following the completion of construction.
- Fluvial erosion and water pollution related to construction shall be controlled by the SWPPP and kept current throughout all site development phases.
- The SWPPP shall include BMPs, as appropriate, given the specific circumstances of the site and project.
- The SWPPP shall be submitted to the RWQCB in compliance with the requirements of the GP.
- A spill prevention and countermeasure plan shall be incorporated into the SWPPP.

Dewatering, as required to install the new boat launching ramp, shall be conducted consistent with RWQCB requirements and as such would not result in a violation of water quality standards or waste discharge requirements.

b) Substantially deplete groundwater supplies or interfere substantially with groundwater recharge such that there would be a net deficit in aquifer volume or a lowering of the local groundwater

table level (e.g., the production rate of pre-existing nearby wells would drop to a level which would not support existing land uses or planned uses for which permits have been granted)?

Less Than Significant Impact. The proposed project would not result in the construction of large areas of impervious surfaces that would prevent water from infiltrating into the groundwater nor would it result in direct additions or withdrawals to existing groundwater. Dewatering would be required for installation of the new launch ramp. However, no groundwater would be extracted per se. Dewatering would be conducted in compliance with requirements of the Regional Water Quality Control Board (RWQCB). Water demand would be slightly increase over the existing level of demand due to proposed improvements; however, as described elsewhere, the increase in use of the site is not anticipated to be substantial. Therefore, the increased demand for water resulting from implementation of the proposed project is not expected to be signicant and would not substantially deplete ground supplies such that there would be a net deficit in aquifer volume or a lowering of the groundwater table level. This impact is considered less than significant.

c) Substantially alter the existing drainage pattern of the site or area, including through the alteration of the course of a stream or river, in a manner which would result in substantial erosion or siltation on- or off-site?

Less Than Significant Impact. No significant change in either drainage patterns or on-site or off-site effects from erosion and siltation would occur. Topography in the project area is mostly flat and the existing grade would not substantially change. Existing surface runoff sheet flows into adjacent vegetated areas. Implementation of the proposed project would result in a small increase in impervious surfaces (approximately 1,300 square feet) and an associated increase in stormwater runoff. However, minimal alteration to the existing drainage system would result from the proposed project. Surface runoff would continue to sheet flow into adjacent vegetated areas and the increase in stormwater runoff would be minimal. In addition, SCRP will establish an approximately 5,400-square foot vegetated swale in the northeastern portion of the project site, which will serve to capture and filter stormwater. Implementation of the proposed project would replace the existing in-water boat launch facility; no alteration of the course of Hudeman Slough or any stream or river would occur. As described above in Response IX(a), during construction BMPs, such as temporary soil stabilization measures, filtering mechanisms, and proper equipment/materials storage techniques would be implemented so that on-site and off-site erosion and sedimentation would be controlled to the extent practicable. Therefore, this impact would be less than significant.

d) Substantially alter the existing drainage pattern of the site or area, including through the alteration of the course of a stream or river, or substantially increase the rate or amount of surface runoff in a manner which would result in flooding on- or off-site?

Less Than Significant Impact. No significant change in either drainage patterns or on-site or off-site effects from erosion and siltation would occur. The proposed project would replace and improve an existing boat launch ramp, including construction of new paths, campsites and a restroom facility. Installation of the proposed project would result in a small net increase in impervious surfaces and an associated increase in stormwater runoff. However, proposed improvements would not substantially alter the existing drainage pattern of the site or area and the resulting increase in stormwater runoff associated with implementation of the proposed

project would be minimal. As described above, the proposed project would be required to comply with the Sonoma County Storm Water Quality Ordinance (Ordinance Number 4981) and the requirements of the Phase II General Municipal Separate Storm Sewer System (MS4) permit for managing stormwater runoff. These regulations require preparation of a SWPPP, implementation of construction-related BMPs, monitoring of discharges, and implementing postconstruction BMPs to prevent pollutants and sediment from being carried off-site in stormwater runoff. Compliance with these regulations would ensure that construction and operation of the proposed project would ensure that surface runoff would be controlled to the extent practicable. Therefore, the proposed project would not substantially increase the rate or manner of surface runoff, which would result in flooding on- or off-site. This impact would be less than significant.

e) Create or contribute runoff water which would exceed the capacity of existing or planned stormwater drainage systems or provide substantial additional sources of polluted runoff?

Less Than Significant Impact. See Response IX(d).

f) Otherwise substantially degrade water quality?

Less Than Significant Impact. See Response IX(a).

g) Place housing within a 100-year flood hazard area as mapped on a federal Flood Hazard Boundary or Flood Insurance Rate Map or other flood hazard delineation map?

Less Than Significant Impact. No housing units are proposed as part of the project. Therefore, the proposed project would have a less than significant impact related to the placement of housing within a 100-year flood hazard area.

h) Place within a 100-year flood hazard area structures which would impede or redirect flood flows?

Less Than Significant Impact. As described above, a portion of the project site is located within the 100-year floodplain. The remainder of the project site is located in an area that has not been mapped by FEMA. The proposed boat launch facility and other improvements would be built to tolerate this condition. The proposed project would include a floating dock with piles that accommodate tidal fluctuation as well as rising flood levels. Therefore, the proposed improvements would not redirect or impede flood flows.

The Sonoma County Code, Chapter 7B, Flood Damage Protection (Sonoma County 2014), prohibits encroachments, including fill, new construction, substantial improvements, and other development within the adopted floodway unless proposed encroachments would not result in any increase in flood levels. The proposed project would result in the replacement of the existing boat launch facility and construction of other improvements. As part of construction activities, dredge materials would be placed on the upland portion of the project site to accommodate proposed improvements. Potential fill in the floodplain area would be minimal – only enough to provide pads for the campsites. The drainage pattern on site would be maintained and enhanced through construction of the vegetated swale. Therefore, the proposed project would not place within a 100-year flood hazard area structures which would impede or redirect flows. This impact would be less than significant.

i) Expose people or structures to a significant risk of loss, injury or death involving flooding, including flooding of as a result of the failure of a levee or dam?

Less Than Significant Impact. The proposed project site is not located in the inundation area for any levee or dam in the project vicinity (Sonoma County 2008, as amended 2016). As described above, portions of the project site are located within the 100-year floodplain. The elevation of the proposed boat launch or other facilities would not be altered or constructed in a way that would change the vulnerability of the structures or people using them to flooding. Therefore, the proposed project would not expose people or structures to a significant risk of loss, injury or death involving flooding, including flooding as a result of the failure of a levee or dam. This impact would be less than significant.

j) Inundation by seiche, tsunami, or mudflow?

Less Than Significant Impact. Seiches are caused when earthquake ground motions cause water to oscillate from one side to the other of a closed or partially closed body of water such as a lake, bay or reservoir. Such waves can result in damage to structures along the edges of these water bodies. Shoreline areas along Bodega Harbor, Lake Sonoma and similar enclosed bodies of water in Sonoma County are subject to impacts from seiches. As the proposed project is not located along one of these enclosed bodies of water; the proposed project would not be subject to inundation by seiche.

Tsunamis, or seismic tidal waves, are caused by off-shore earthquakes that can trigger large, destructive sea waves. The project site is not located within the tsunami inundation area (California Emergency Management Agency, University of Southern California and the California Geological Survey 2009). Therefore, there is no risk of inundation by tsunami. Mudflows typically occur in mountainous or hilly terrain. The topography of the project area is generally flat and there are not active landslides in the project area. Therefore, the potential for inundation by mudflow is less than significant.

X. LAND USE AND PLANNING.

	ould the project:	Potentially Significant Impact	Potentially Significant Unless Mitigation Incorporated	Less Than Significant Impact	No Impact
a)	Physically divide an established community?				Х
b)	Conflict with any applicable land use plan, policy, or regulation of an agency with jurisdiction over the project (including, but not limited to the general plan, specific plan, local coastal program, or zoning ordinance) adopted for the purpose of avoiding or mitigating an environmental effect?			Х	
c)	Conflict with any applicable habitat conservation plan or natural community conservation plan?				Х

Affected Environment

The project site consists of an existing boat launch facility owned by CDFW, but maintained and operated by SCRP. A remote control model airplane site is accessed through the launch ramp parking lot. Surrounding land uses consist of undeveloped, rural land.

The project site is located within unincorporated Sonoma County and is subject to the land use and zoning designations of the Sonoma County General Plan 2020 (Sonoma County 2008, as amended 2016) and relevant portions of the Sonoma County Code Zoning Regulations Chapter 26 (Sonoma County 2014) Sonoma County designates the site as Land Intensive Agriculture. The Land Extensive Agriculture designation is intended to enhance and protect lands capable of and generally used for animal husbandry and the production of food, fiber, and plant materials. Soil and climate conditions typically result in relatively low production per acre of land. The objective in land extensive agricultural areas shall be to establish densities and parcel sizes that are conducive to continued agricultural production.

The Sonoma County Zoning Code specifies that the parcel is zoned Land Extensive Agriculture (LEA), one dwelling unit per 100 acres (LEA B6 100Z) with a Biotic Resource Overlay (BRF2). Uses in the LEA district include: animal husbandry, beekeeping, agricultural cultivation, agricultural support services, farm retail, dwelling units, accessory buildings, minor timberland conversion, vacation rentals, bed and breakfast inns, agricultural farmstays, non-commercial composting, and small-scale agricultural processing facility. Recreational facilities, including campgrounds are permitted in the LEA district with a Use Permit. The purpose of the Biotic Resources Overlay District is to protect biotic resource communities including critical habitat areas and riparian corridors for their habitat and environmental value.

Discussion

a) Physically divide an established community?

No Impact. The physical division of an established community typically refers to the construction of a physical feature (such as an interstate highway or railroad tracks) or removal of a means of access (such as a local road or bridge) that would impair mobility within an existing community, or between a community and outlying areas. The proposed project would replace and

improve an existing recreational facility in an isolated, rural area. The proposed project would not physically divide an established community.

b) Conflict with any applicable land use plan, policy, or regulation of an agency with jurisdiction over the project (including, but not limited to the general plan, specific plan, local coastal program, or zoning ordinance) adopted for the purpose of avoiding or mitigating an environmental effect?

Less Than Significant Impact. According to the Sonoma County General Plan (2008, as amended 2016), the project site has a land use designation of Land Extensive Agriculture. The Sonoma County Zoning Code (2014) specifies that the parcel is zoned Land Extensive Agriculture with a Biotic Resources Overlay. The proposed project would replace and improve an existing boat launch facility. The project site is not currently used for agricultural purposes and the proposed project would not result in the conversion of adjacent land uses or conflict with applicable Sonoma County land use designations or zoning standards. The proposed project would not conflict with any applicable land use plan, policy or regulation with jurisdiction over the project.

c) Conflict with any applicable habitat conservation plan or natural community conservation plan?

No Impact. Habitat conservation plans and natural community conservation plans are sitespecific plans to address effects on sensitive species of plants and animals. The project site is not located in an area subject to a habitat conservation plan or natural community conservation plan. In the vicinity of the project site, a restoration plan is underway to restore the 3,300-acre Skaggs Island (a former military base) and the adjacent 1,100-acre Haire Ranch to tidal wetlands and create recreational trails and public access for wildlife viewing. While the details of the restoration plan have not yet been developed, implementation of the proposed project would not conflict with the plans intent to restore wetlands or provide recreational trails. Therefore, the proposed project would not conflict with the provisions of an adopted Habitat Conservation Plan, Natural Community Conservation Plan, or other approved local, regional, or state habitat conservation plan.

XI. MINERAL RESOURCES.

Would the project:	Potentially Significant Impact	Less Than Significant With Mitigation Incorporated	Less Than Significant Impact	No Impact
a) Result in the loss of availability of a known mineral resource that would be of value to the region and the residents of the State?				Х
 b) Result in the loss of availability of a locally-important mineral resource recovery site delineated on a local general plan, specific plan or other land use plan? 				Х

Affected Environment

Minerals are any naturally occurring chemical element or compound, or groups of elements and compounds, formed from inorganic processes and organic substances including, but not limited to, coal, peat and oil bearing rock, but excluding geothermal resources, natural gas and petroleum. Rock, sand, gravel and earth are also considered minerals by the Department of Conservation when extracted by surface mining operations. The project site is not located in a designated mineral resource area (Sonoma County Permit and Resources Management Department).

Discussion

a) Result in the loss of availability of a known mineral resource that would be of value to the region and the residents of the State?

No Impact. No known mineral resources are located on or near the project site. The site is not zoned MR (Mineral Resources). The proposed project would not result in the loss of availability of a known mineral resource.

b) Result in the loss of availability of a locally-important mineral resource recovery site delineated on a local general plan, specific plan or other land use plan?

No Impact. The project site is not a mineral resource recovery site.

XII. NOISE.

W	ould the project result in:	Potentially Significant Impact	Less Than Significant With Mitigation Incorporated	Less Than Significant Impact	No Impact
a)	Exposure of persons to or generation of noise levels in excess of standards established in the local general plan or noise ordinance, or applicable standards of other agencies?			Х	
b)	Exposure of persons to or generation of excessive ground borne vibration or ground borne noise levels?			Х	
c)	A substantial permanent increase in ambient noise levels in the project vicinity above levels existing without the project?				Х
d)	A substantial temporary or periodic increase in ambient noise levels in the project vicinity above levels existing without the project?			Х	
e)	For a project located within an airport land use plan or, where such a plan has not been adopted, within 2 miles of a public airport or public use airport, would the project expose people residing or working in the project area to excessive noise levels?				Х
f)	For a project within the vicinity of a private airstrip, would the project expose people residing or working in the project area to excessive noise levels?				Х

Affected Environment

Noise is usually defined as unwanted sound. Noise consists of any sound that may produce physiological or psychological damage and/or interfere with communication, work, rest, recreation, or sleep. Several noise measurement scales exist that are used to describe noise in a particular location. A *decibel* (dB) is a unit of measurement that indicates the relative intensity of a sound. The 0 point on the dB scale is based on the lowest sound level that the healthy, unimpaired human ear can detect. Changes of 3.0 dB or less are only perceptible in laboratory environments. Audible increases in noise levels generally refer to a change of 3.0 dB or more, as this level has been found to be barely perceptible to the human ear in outdoor environments. Sound levels in dB are calculated on a logarithmic basis. An increase of 10 dB represents a 10-fold increase in acoustic energy, while 20 dB is 100 times more intense, and 30 dB is 1,000 times more intense. Each 10 dB increase in sound level is perceived as approximately a doubling of loudness. Sound intensity is normally measured through the *A-weighted sound level* (dBA). This scale gives greater weight to the frequencies of sound to which the human ear is most sensitive.

The primary existing noise source in the project area is vehicle traffic on roadways in the project area. The level of vehicular noise generally varies with the volume of traffic, the number of trucks or buses, the speed of traffic, and the distance from the roadway. The road to the project site is located in an isolated rural area, is not well-traveled, and does not continue past the project site. Therefore, vehicular noise in the project area is minimal. According to Figure NE-1, Location of Significant Noise Sources and Noise Monitoring Sites, in the Sonoma County General Plan 2020 (2008, as amended 2016), the project site is not located near a noise-impacted road segment. No significant sources of industrial or stationary noise are present in the project area.

The proposed project would replace and improve an existing boat ramp launch facility and make other improvements within the project site. As outlined in the project description, the project site is located in an undeveloped, rural area. No sensitive receptors (e.g., residential uses) are located in proximity to the project site.

The Noise Element of the Sonoma County General Plan 2020 (2008, as amended 2016) establishes noise level performance standards to be applied for noise producing land uses, which may affect noise sensitive land uses and new noise sensitive land uses proposed near noise generating land uses. Table E below identifies the maximum allowable exterior noise exposures for non-transportation noise sources.

Table E: Maximum Allowable Exterior Noise Exposures for Non-transportation Noise Sources

Hourly Noise Metric ¹ , dBA	Daytime	Nighttime			
	(7 a.m. to 10 p.m.)	(10 p.m. to 7 a.m.)			
L50 (30 minutes in any hour)	50	45			
L25 (15 minutes in any hour)	55	50			
L08 (4 minutes 48 seconds in any hour)	60	55			
L02 (72 seconds in any hour)	65	60			
¹ The sound level exceeded n% of the time	in any hour. For example, the	L50 is the value exceeded			
50% of the time or 30 minutes in any hour; this is the median noise level. The L02 is the sound level					
exceeded 1 minute in any hour.					

Source: Sonoma County General Plan 2020 (2008, as amended 2016)

Discussion

a) Exposure of persons to or generation of noise levels in excess of standards established in the local general plan or noise ordinance, or applicable standards of other agencies?

Less Than Significant Impact. The long-term operational and short-term construction noise impacts of the proposed project are described below.

Long-Term Operational Impacts. Operation of the proposed project would not result in exposure of persons to or generation of noise levels in excess of standards established in the Sonoma County General Plan 2020 Noise Element (2008, as amended 2016), since no significant vehicular traffic or other operational noise would be generated.

As described above, the project site is not located near a noise-impacted road segment and no significant sources of industrial or stationary noise are present in the project area. Therefore, recreationists at the project site would not be exposed to significant noise levels. Recreationists using the facility may be talking and thus generate noise, however, according to the Sonoma County General Plan 2020 Noise Element, an ordinary conversation at 3 feet away has a sound level of approximately 60 dBA. This level would drop off significantly at 100 feet from the source. As there are no sensitive receptors located in proximity to the site and operation of the proposed improvements would not generate sound levels that would exceed maximum allowable noise exposures, the proposed project would not result in exposure of persons or generation of noise levels in excess of established standards. This impact is less than significant.

Short-Term (Construction) Impacts. Construction of the proposed project would add short-term and intermittent noise from use of equipment and vehicles. Noise impacts from construction crew commutes and the transport of construction equipment and materials to the project site would incrementally increase noise levels on access roads leading to the site. However, no sensitive receptors are located in proximity to the project site. Further, the existing boat launch facility is currently close and would remain closed throughout the construction period. Therefore, traffic associated with worker commute and equipment transport to the project site would be less than significant.

The proposed project would require the use of earthmoving equipment including excavators, loaders, and dump trucks. Typical operating cycles for these types of construction equipment may involve one or two minutes of full power operation followed by three to four minutes at lower power settings. Noise typically associated with the use of construction equipment is estimated between 79 and 89 dBA L_{max} at a distance of 50 feet from the operating construction equipment. Noise associated with the use of pavers, pumps and haul trucks would be up to 90 dBA L_{max} at a distance of 100 feet. At a distance of 1,000 feet from the construction area, construction noise levels would be expected to attenuate by 26 dBA resulting in maximum noise levels at sensitive receptors of 64 dBA. This level would be consistent with ambient noise conditions from traffic and other existing sources of noise in the project vicinity. Therefore, construction period noise is not expected to be significant, given that construction noise would be short-term and intermittent and no residents are located in the immediate vicinity of the project site.

b) Result in exposure of persons to or generation of excessive ground borne vibration or ground borne noise levels?

Less Than Significant Impact. Development of the proposed project would not result in excessive ground borne vibration or noise levels. There may be relatively minor vibrations from the use of trucks, torque down piles, or other equipment during construction activities such as excavation and installation of the new launch ramp. However, this ground borne condition from such equipment would be relatively minor, intermittent, short-term, and restricted to daytime hours. Additionally, noise sensitive receptors are not located in the immediate vicinity of the construction areas and the existing boat launch facility is currently close and would remain closed throughout the construction period. Therefore, this impact would be less than significant.

c) Result in a substantial permanent increase in ambient noise levels in the project vicinity above levels existing without the project?

No Impact. The long-term use of the project is for a recreational facility. As described above, recreationists using the facility may be talking and thus generate noise; however, this land use would not generate increased ambient noise levels. The current use of the site allows for non-motorized and small (less than 24-foot) motorized boats. These uses would continue after project construction. No sensitive receptors are located in proximity to the project site and operation of operation of the proposed project would not generate substantial noise. Therefore, the proposed project would not result in a substantial permanent increase in ambient noise levels in the project vicinity above levels existing without the project.

d) Result in a substantial temporary or periodic increase in ambient noise levels in the project vicinity above levels existing without the project?

Less Than Significant Impact. Temporary intermittent noise from short-term construction activities associated with the development of the project would occur. The level would be elevated compared to existing ambient noise. However, it would be a short-term source and therefore would not be considered significant. No substantial increase in existing ambient noise levels would result from long-term operation of the project. Compliance with the Sonoma County General Plan 2020 Noise Element, which establishes noise level performance standards, would reduce potential construction-related noise impacts to a level below significance.

e) For a project located within an airport land use plan or, where such a plan has not been adopted, within 2 miles of a public airport or public use airport, would the project expose people residing or working in the project area to excessive noise levels?

No Impact. The project site is not located within an airport land use plan, or within two miles of a public airport or public use airport. The closest airports to the project site are the Sonoma Valley Airport, approximately 5 miles northwest and Sonoma Skypark, approximately 6 miles north. Therefore, the proposed project would not expose people residing or working in the project area to excessive noise levels.

f) For a project within the vicinity of a private airstrip, would the project expose people residing or working in the project area to excessive noise levels?

No Impact. The proposed project is not located within the vicinity of a private airstrip.

XIII. POPULATION AND HOUSING

Would the project:	Potentially Significant Impact	Less Than Significant With Mitigation Incorporated	Less Than Significant Impact	No Impact
a) Induce substantial population growth in an area, either directly (for example, by proposing new homes and businesses) or indirectly (for example, through extension of roads or other infrastructure)?				Х
b) Displace substantial numbers of existing housing, necessitating the construction of replacement housing elsewhere?				Х
c) Displace substantial numbers of people, necessitating the construction of replacement housing elsewhere?				Х

Affected Environment

The project site consists of an existing boat launch facility owned by CDFW, but maintained and operated by SCRP. A remote control model airplane site is accessed through the launch ramp parking lot. Surrounding land uses consist of undeveloped, rural land.

Discussion

a) Induce substantial population growth in an area, either directly (for example, by proposing new homes and businesses) or indirectly (for example, through extension of roads or other infrastructure)?

No Impact. The proposed project would replace and improve an existing boat launch facility. The project would not include construction of homes or infrastructure, result in the conversion of adjacent land uses, or provide access to previously inaccessible areas, and therefore would not induce substantial population growth.

b) Displace substantial numbers of existing housing, necessitating the construction of replacement housing elsewhere?

No Impact. The proposed project would be located within the area of the existing boat launch facility, and does not contain housing and would not displace existing housing.

c) Displace substantial numbers of people, necessitating the construction of replacement housing elsewhere?

No Impact. No people will be displaced by the project.

XIVI. PUBLIC SERVICES

		Potentially Significant Impact	Less Than Significant With Mitigation Incorporated	Less Than Significant Impact	No Impact
a)	Would the project result in substantial adverse physical impacts associated with the provision of new or physically altered governmental facilities, need for new or physically altered government facilities, the construction of which could cause significant environmental impacts, in order to maintain acceptable service ratios, response times, or other performance objectives for any of the public services:				
	Fire protection?			Х	
	Police protection?			Х	
	Schools?				Х
	Parks?			Х	
	Other public facilities?				Х

Affected Environment

The project site is located in unincorporated Sonoma County served by the following existing public services.

Police Protection. Police protection is provided by the Sonoma County Sheriff's Office, which has over 275 Deputy Sheriffs in the Patrol Bureau, Investigations Bureau, Court Security, and Transportation Bureau (Sonoma County Sheriff's Office 2014). The Sonoma Valley Substation is located at 810 Grove Street in Sonoma.

Fire Protection. Fire protection and emergency response services in Sonoma County is provided by a number of different agencies, including 15 Volunteer Fire Companies (Community Service Area 40), 17 Fire Protection Districts, and independent municipal fire departments (e.g., cities of Cloverdale, Healdsburg, Petaluma, Santa Rosa, Sebastopol, and Sonoma). Additional fire protection services in the unincorporated parts of the county are provided by the California Department of Forestry and Fire Protection (CDF) (Sonoma County Permit and Resource Management Department 2006).

Schools. There are 40 school districts in Sonoma County governing 169 public schools, including 92 elementary schools, 20 middle/junior high schools, 15 high schools, 29 alternative schools, and 20 charter schools.

Parks. For a discussion of parks, see Section XV. Recreation.

Other Public Facilities. The project site is located in an isolated, rural area. No other public facilities are located in proximity to the project site.

Discussion

- a) Would the project result in substantial adverse physical impacts associated with the provision of new or physically altered governmental facilities, need for new or physically altered governmental facilities, the construction of which could cause significant environmental impacts, in order to maintain acceptable service ratios, response times or other performance objectives for any of the public services: Fire protection, police protection, schools, parks, other public facilities?
 - *i. Fire Protection:* Less Than Significant Impact. The proposed project would result in a small increase in the demand for fire protection and emergency services due to increased use and development at the project site. However, because proposed improvements would be for recreation, and would not include housing units or other structures, the incremental increase in demand for fire protection services would not be significant and would not exceed the physical and financial capabilities of the Fire Department, resulting in the need for new or expanded fire services. In addition, proposed improvement would be located within an existing recreational facility, which is clearly marked and signed to aid in access and timely response in medical emergencies. Therefore, impacts to fire protection would be less than significant.
 - *ii Police Protection:* Less Than Significant Impact. Public use of the boat launch facility would result in a small increase in the demand for police services due to the increased use and development at the project site, particularly overnight use by campers at the proposed campground. However, due to the limited campsites proposed, the incremental increase in calls is not anticipated to generate the need for additional officers or equipment. There will be no anticipated significant increased need for police protection resulting from the project, therefore, impacts to police protection would be less than significant.
 - *iii Schools:* **No Impact.** The proposed project will not generate additional students; nor will it significantly increase demand for additional school facilities.
 - iv. Parks: Less Than Significant Impact. See Section XV. Recreation
 - v. *Other Public Facilities*: **No Impact.** The proposed project would not result in the construction of housing or employment that would result in an increase in population using public facilities. In addition, no other public facilities are located in proximity to the proposed project. Therefore, the proposed project would not significantly increase demand for other public facilities.

XV. RECREATION

	Potentially Significant Impact	Less Than Significant with Mitigation Incorporated	Less Than Significant Impact	No Impact
a) Would the project increase the use of existing neighborhood and regional parks or other recreational facilities such that substantial physical deterioration of the facility would occur or be accelerated?			Х	
b) Does the project include recreational facilities or require the construction or expansion of recreational facilities which might have an adverse physical effect on the environment?		Х		

Affected Environment

Within Sonoma County there are two State Park Districts, the United States Army Corps of Engineers (Corps) Lake Sonoma Recreation Area, Sonoma County Regional Parks, park and recreation departments of five cities, and three special park districts that provide a variety of parklands within the County (Sonoma County Permit and Resource Management Department). The project site is an existing recreational facility owned by CDFW, but maintained and operated by SCRP. A remote control model airplane site is located adjacent to the existing boat launch facility.

Discussion

a) Would the project increase the use of existing neighborhood and regional parks or other recreational facilities such that substantial physical deterioration of the facility would occur or be accelerated?

Less Than Significant Impact. The proposed project would replace and improve the existing boat launch ramp facility. Proposed improvements include: a reconstructed boat launch ramp, a reconstructed boarding dock, a new low freeboard dock, a repaved and expanded parking lot, restroom facility, campground with five (5) tent spaces and a host trailer site, and ADA-accessible path. Implementation of the proposed project would likely increase the use of the site. However, it is not anticipated that such an increase in use would result in a physical deterioration of the facility. Implementation of the proposed project is not anticipated to increase the use of other existing neighborhood and regional parks or other recreational facilities. Therefore, this impact is considered less than significant.

b) Does the project include recreational facilities or require the construction or expansion of recreational facilities which might have an adverse physical effect on the environment?

Potentially Significant Unless Mitigation Incorporated. The proposed project would replace and improve an existing recreational facility. Implementation of the mitigation measures contained in this Initial Study would ensure that proposed improvements would not have an adverse physical effect on the environment.

XV. TRANSPORTATION/TRAFFIC

W	ould the project:	Potentially Significant Impact	Less Than Significant with Mitigation Incorporated	Less Than Significant Impact	No Impact
a)	Conflict with an applicable plan, ordinance or policy establishing measures of effectiveness for the performance of the circulation system, taking into account all modes of transportation including mass transit and non-motorized travel and relevant components of the circulation system, including but not limited to intersections, streets, highways and freeways, pedestrian and bicycle paths, and mass transit?			Х	
b)	Conflict with an applicable congestion management program, including, but not limited to level of service standards and travel demand measures, or other standards established by the county congestion management agency for designated roads or highways?			Х	
c)	Result in a change in air traffic patterns, including either an increase in traffic levels or a change in location that result in substantial safety risks?				Х
d)	Substantially increase hazards due to a design feature (e.g., sharp curves or dangerous intersections) or incompatible uses (e.g., farm equipment)?				Х
e)	Result in inadequate emergency access?			Х	
f)	Conflict with adopted polices, plans, or programs regarding public transit, bicycle, or pedestrian facilities, or otherwise decrease the performance or safety of such facilities?			Х	

Affected Environment

The boat launch facility is located on Hudeman Slough, a tributary of Sonoma Creek. By land it is accessed from Highway 12 at Ramal Road, continuing 3.7 miles south and east to Skaggs Island Road, and then 1.4 miles south to the site. The facility is located on property owned by the California Department of Fish & Wildlife, but is maintained under agreement by SCRP.

Discussion

a) Conflict with an applicable plan, ordinance or policy establishing measures of effectiveness for the performance of the circulation system, taking into account all modes of transportation including mass transit and non-motorized travel and relevant components of the circulation system, including but not limited to intersections, streets, highways and freeways, pedestrian and bicycle paths, and mass transit?

Less Than Significant Impact. The proposed project consists of replacement and improvement of an existing boat launch facility operated by SCRP. Operation of the proposed project would have negligible impacts on the area's transportation system as continued operation of the recreational facility would generate minimal additional vehicular traffic based on the following: 1) some users of the boat launch facility may already be accessing the site and would not generate unique trips; 2) proposed improvement would not increase the number of parking spaces available at the site; 3) use of the site generally occurs during weekends and weekday non-peak

hours; and 4) the site is accessed via Skaggs Island Road, a low-volume rural road with no traffic congestion. Therefore, the trip generation for the proposed project would not be significant enough to degrade the level of service (LOS) of nearby intersections or roadways. Implementation of the proposed project would improve circulation in the parking lot.

A small increase in traffic would occur in the project area during the construction phase of the proposed project from construction vehicles and construction workers accessing the site. However, these impacts would be short-term, occurring only during the construction period and are not expected to exceed a level of service standard for roads or highways in Sonoma County. Use of the boat launch would not be permitted during construction of upgrades to the ramp and other proposed improvements, but closures would not affect through traffic continuing past the facility or accessing the model airplane facility. As outlined in the contract specifications, traffic barricades and signage would be placed at appropriate locations adjacent to the work area prior to and during construction to alert visitors that the facility is not accessible. This impact would be less than significant.

b) Conflict with an applicable congestion management program, including, but not limited to level of service standards and travel demand measures, or other standards established by the county congestion management agency for designated roads or highways?

Less Than Significant Impact. As described above, continued operation of the boat launch facility would have negligible impacts on the area's transportation system as it would generate minimal additional vehicular traffic over existing conditions. Use of construction vehicles and equipment during project construction would result in a minor, temporary increase in vehicle traffic in the area around the project site. However, construction activities would be temporary and are not expected to conflict with an applicable congestion management program. This impact would be less than significant.

c) Result in a change in air traffic patterns, including either an increase in traffic levels or a change in location that result in substantial safety risks?

No Impact. The proposed project is a recreation project and would not result in any changes in air traffic patterns or levels of air traffic.

d) Substantially increase hazards due to a design feature (e.g., sharp curves or dangerous intersections) or incompatible uses (e.g., farm equipment)?

No Impact. The proposed project entails replacement of and improvements to an existing boat launch facility. Implementation of these repairs would increase the safety of the existing boat launch facility, and make other needed improvements with campsites, a restroom and ADA accessibility. No impacts related to safety hazards would occur as a result of the proposed project.

e) Result in inadequate emergency access?

Less Than Significant Impact. The proposed project consists of replacement and improvement of an existing boat launch facility within the existing site. Once completed, the proposed project would not result in inadequate emergency access. During construction activities, there could be slight delays to emergency access due to construction vehicles accessing the project site. However, construction activities would be short-term and temporary. The project's effects on

emergency access would be limited to construction of the project and would be temporary in nature. Implementation of the proposed project would improve circulation in the parking lot. Therefore, the proposed project would not result in inadequate emergency access.

f) Conflict with adopted polices, plans, or programs regarding public transit, bicycle, or pedestrian facilities, or otherwise decrease the performance or safety of such facilities?

Less Than Significant Impact. The proposed project does not include any activities or construction of structures that would affect alternative transportation facilities or use, so there would be no impacts on alternative transportation. Implementation of the proposed project would improve access for boating in Hudeman Slough. The project would not conflict with adopted policies or programs supporting alternative transportation.

XVII. UTILITIES AND SERVICE SYSTEMS

Would the project:	Potentially Significant Impact	Less Than Significant With Mitigation Incorporated	Less Than Significant Impact	No Impact
a) Exceed wastewater treatment requirements of the applicable Regional Water Quality Control Board?			X	
b) Require or result in the construction of new water or wastewater treatment facilities or expansion of existing facilities, the construction of which could cause significant environmental effects?			Х	
c) Require or result in the construction of new storm water drainage facilities or expansion of existing facilities, the construction of which could cause significant environmental effects?			Х	
 d) Have sufficient water supplies available to serve the project from existing entitlements and resources, or are new or expanded entitlements needed? 			Х	
e) Result in a determination by the wastewater treatment provider which serves or may serve the project that it has adequate capacity to serve the project's projected demand in addition to the provider's existing commitments?			Х	
f) Be served by a landfill with sufficient permitted capacity to accommodate the project's solid waste disposal needs?			X	
g) Comply with federal, State, and local statutes and regulations related to solid waste?				Х

Affected Environment

A variety of local and regional purveyors provide and maintain utility and service system facilities associated with electricity, water, stormwater, wastewater, solid waste, communications and natural gas in Sonoma County. There are no known underground utilities at the site.

Discussion

a) Exceed wastewater treatment requirements of the applicable Regional Water Quality Control Board?

Less Than Significant Impact. As described in Section IX(a), implementation of the proposed project would not lead to an exceedance of wastewater treatment requirements of the applicable Regional Water Quality Control Board. The proposed project would entail construction of a boat launch facility and associated improvements, including a new restroom facility with septic tanks. The proposed restroom would consist of a pump-out unit with holding tanks. It is expected that this one restroom would generate a relatively small amount of wastewater, which would not exceed the wastewater treatment requirements of the Regional Water Quality Control Board.

Project construction would result in the discharge of potable and non-potable water. Discharge of potable and non-potable water will be in compliance with National Pollution Discharge Elimination System (NPDES) Municipal Regional Permit requirements. Dewatering of the work area, as needed, shall be consistent with RWQCB requirements and as such would not result in a violation of water quality standards or waste discharge requirements and this impact would be less than significant.

b) Require or result in the construction of new water or wastewater treatment facilities or expansion of existing facilities, the construction of which could cause significant environmental effects?

Less Than Significant Impact. As outlined in the project description, the proposed project would include construction of a restroom facility. Septic tanks would be installed as part of the foundation work for the restroom. As described in Response VI(e), the proposed restroom would consist of a pump out unit with holding tanks. The amount of wastewater generated by the proposed project would be minimal. Therefore, no wastewater treatment facilities or expansion of existing facilities would be required. No potable water would be provided at the site; therefore, no new water facilities would be constructed and this impact would be less than significant.

c) Require or result in the construction of new storm water drainage facilities or expansion of existing facilities, the construction of which could cause significant environmental effects?

Less Than Significant Impact. The proposed project would entail construction of a replacement boat launch ramp and associated improvements (e.g., restroom, paths, campsites) within the area of the existing facility. Implementation of the proposed project would result in a small increase in impervious surfaces and an associated increase in stormwater runoff. However, minimal alteration to the existing drainage system would result from the proposed project. Surface runoff would continue to sheet flow into adjacent vegetated areas and the increase in stormwater runoff would be minimal. In addition, SCRP will establish an approximately 5,400-square foot vegetated swale in the northeastern portion of the project site, which will also serve to capture and filter stormwater and further reduce the already less than significant impacts. Therefore, the proposed project would not require or result in the construction of new storm water drainage facilities or expansion of existing facilities and this impact would be less than significant.

d) Have sufficient water supplies available to serve the project from existing entitlements and resources, or are new or expanded entitlements needed?

Less Than Significant Impact. See XVII(b), above.

e) Result in a determination by the wastewater treatment provider which serves or may serve the project that it has adequate capacity to serve the project's projected demand in addition to the provider's existing commitments?

Less Than Significant Impact. See XVII(b), above.

f) Be served by a landfill with sufficient permitted capacity to accommodate the project's solid waste disposal needs?

Less Than Significant Impact. Project construction would generate solid wastes including construction materials, vegetative matter, surplus soil, demolition debris (e.g., broken or removed

concrete, masonry, paving), wood, scrap metal, and general refuse, and these wastes would need to be disposed of in local or regional facilities. Non-hazardous metal and non-metal waste would be hauled to local disposal centers for recycling or taken to landfills. Surplus soils would be reused to the maximum extent possible. The amount of solid waste generated by both users of the facility and construction of the proposed project would not substantially decrease the amount of space in the Central Landfill, which serves the project site. The Central Landfill is the only operating landfill within Sonoma County. The landfill is owned by the County, and is permitted to accept up to 2,500 tons per day of non-hazardous municipal solid waste. Solid waste disposal off-site would comply with all local, State, and federal requirements. The project would generate limited solid waste once completed. Impacts related to solid waste disposal are considered less than significant.

g) Comply with federal, State, and local statutes and regulations related to solid waste?

No Impact. Sonoma County has a solid waste management program in place that provides solid waste collection and disposal services for the entire County. The program can accommodate the permitted collection and disposal of the waste that will result from the proposed project. The project would comply with all federal, State, and local statutes and regulations related to solid waste.

XVIII. MANDATORY FINDINGS OF SIGNIFICANCE

	Potentially Significant Impact	Less Than Significant with Mitigation Incorporated	Less Than Significant Impact	No Impact
a) Does the project have the potential to degrade the quality of the environment, substantially reduce the habitat of a fish or wildlife species, cause a fish or wildlife population to drop below self- sustaining levels, threaten to eliminate a plant or animal community, reduce the number or restrict the range of a rare or endangered plant or animal, or eliminate important examples of the major periods of California history or prehistory?		х		
 b) Does the project have impacts that are individually limited, but cumulatively considerable? (Cumulatively considerable" means that the incremental effects of a project are considerable when viewed in connection with the effects of past projects, the effects of other current projects, and the effects of probable future projects.) 			Х	
c) Does the project have environmental effects which will cause substantial adverse effects on human beings, either directly or indirectly?		Х		

a) Does the project have the potential to degrade the quality of the environment, substantially reduce the habitat of a fish or wildlife species, cause a fish or wildlife population to drop below self-sustaining levels, threaten to eliminate a plant or animal community, reduce the number or restrict the range of a rare or endangered plant or animal, or eliminate important examples of the major periods of California history or prehistory?

Less Than Significant With Mitigation Incorporated. As described in this Initial Study, implementation of the proposed project would have the potential to adversely impact special-status animal species, wetlands, native grassland and previously undiscovered cultural and paleontological resources and/or human remains. Implementation of the mitigation measures recommended in this Initial Study would ensure that construction and operation of the proposed project would not: 1) degrade the quality of the environment; 2) substantially reduce the habitat of a fish or wildlife species; 3) cause a fish or wildlife population to drop below self-sustaining levels; 4) threaten to eliminate a plant or animal community; 5) reduce the number or restrict the range of a rare or endangered plant or animal; or 6) eliminate important examples of the major periods of California history or prehistory.

b) Does the project have impacts that are individually limited, but cumulatively considerable? ("Cumulatively considerable" means that the incremental effects of a project are considerable when viewed in connection with the effects of past projects, the effects of other current projects, and the effects of probable future projects.)

Less Than Significant Impact. The impacts of the proposed project would be individually limited and not cumulatively considerable. The proposed project would entail replacement of and improvements to an existing boat launch facility, including a new boat launch ramp, new low freeboard dock, restroom, paths, and campsite. As described in this Initial Study, impacts

associated with the proposed project would be temporary, construction-related and would be reduced to a less than significant level with implementation of the mitigation measures contained herein. No other projects would be under construction at the same time as the proposed project. Therefore, the proposed project would not make a considerable contribution toward a cumulative impact related to construction. Additionally, the proposed project would not generate a significant amount of greenhouse gas emissions and would therefore not result in a cumulatively considerable impact to global climate change.

c) Does the project have environmental effects which will cause substantial adverse effects on human beings, either directly or indirectly?

Less Than Significant With Mitigation Incorporated. As described in this Initial Study, any potential environmental impacts from the proposed project would be reduced to a less than significant level with the implementation of the recommended mitigation measures. With implementation of measures both incorporated into the project design and recommended as mitigations to reduce the impacts associated with air quality, biological resources, and cultural resources, the proposed project would not result in substantial adverse effects on human beings.

REPORT PREPARERS AND REFERENCES

REPORT PREPARERS

LSA Associates, Inc.

157 Park Place Point Richmond, CA 94801

> Laura Lafler, Principal, Senior Environmental Planner Shanna Guiler, AICP, Senior Planner Clint Kellner, Associate/Biologist Neal Kaptain, Associate/Senior Cultural Resources Manager

REFERENCES

Bay Area Air Quality Management District, 2010. Bay Area 2010 Clean Air Plan. September 15.

Bay Area Air Quality Management District, 2017. Bay Area Air Quality Management District CEQA Guidelines. May. Available online at: <u>http://www.baaqmd.gov/plans-and-climate/california-</u>environmental-quality-act-ceqa/updated-ceqa-guidelines (accessed November 1, 2017)

California Air Resources Board, 2014. iADAM Air Quality Data Statistics. Available at <u>http://www.arb.ca.gov/adam/</u>. (accessed October 29, 2014)

- California Department of Conservation, Division of Land Resource Protection, 2014. *Sonoma County Important Farmland 2012.* October. Available online at: <u>ftp://ftp.consrv.ca.gov/pub/dlrp/FMMP/pdf/2012/son12.pdf</u> (accessed October 29, 2014).
- California Department of Conservation, 1983. State of California Special Studies Zones. 1 July. Available online at: <u>http://www.quake.ca.gov/gmaps/WH/regulatorymaps.htm</u> (Accessed October 30, 2014).
- California Department of Fish and Wildlife (CDFW). 2014. California Natural Diversity Database (CNDDB), Commercial Version dated June 1, 2014. Biogeographic Data Branch, California Department of Fish and Game, Sacramento.
- California Department of Transportation, 2014. California Scenic Highway Program. 5 May. Available online at: <u>http://www.dot.ca.gov/hq/LandArch/scenic_highways/index.htm</u> (Accessed October 29, 2014).
- California Emergency Management Agency, University of Southern California, and the California Geological Survey, 2009. Tsunami Inundation Map for Emergency Planning, State of California – County of Sonoma, Sears Point Quadrangle, Petaluma Point Quadrangle. 15 June. Available

online at:

http://www.conservation.ca.gov/cgs/geologic_hazards/Tsunami/Inundation_Maps/Sonoma/Docu ments/Tsunami_Inundation_SearsPointPetalumaPoint_Quads_Sonoma.pdf (Accessed November 5, 2014).

- California Geological Survey, 2010. 150th Anniversary Geologic Map of California. Geological Survey, Sacramento, California.
- Department of Toxic Substances Control, 2007. Envirostor website. Available online at: <u>http://www.envirostor.dtsc.ca.gov/public/</u> (Accessed October 30, 2014)
- Federal Emergency Management Agency, 2008. Flood Insurance Rate Map, Sonoma County and Unincorporated Areas (Map Number 06097C1035E). 2 December. Available online at: https://msc.fema.gov/portal (Accessed January 12, 2015)
- Helley, E.J., K.R. LaJoie, W.E. Spangle, and M.L.Blair, 1979. Flatland Deposits Their Geology and Engineering Properties and Their Importance to Comprehensive Planning. Geological Survey Professional Paper 943. United States Governmental Printing Office, Washington.
- Long-Term Management Strategy (LTMS). 2014. Draft April 2014. LTMS Update Programmatic ESA Consultation with NOAA: Proposed Windows Modifications and Additional Measures for Salmonids and Green Sturgeon. <u>http://bayplanningcoalition.org/wp-</u> <u>content/uploads/2014/04/LTMS-update-for-NMFS-consultation-04-7-14.pdf October 20</u>, 2014.
- LSA Associates, Inc. 2014. Cultural Resources Constraints Review for the Hudeman Slough Boat Launch Facility Improvement Project, Sonoma County. 24 October.

National Resource Conservation Services, date. Web Soil Survey. Available online at: <u>http://websoilsurvey.nrcs.usda.gov/app/WebSoilSurvey.aspx</u> (Accessed October 30, 2014).

- Sonoma County, 2008, as amended 2016. Sonoma County General Plan 2020. Available online at: <u>http://www.sonoma-county.org/PRMD/gp2020/index.htm</u> (Accessed October 29, 2014)
- Sonoma County, 2008, as amended 2016. Sonoma County General Plan 2020, Figure PS-1c. April. Available online: <u>http://www.sonoma-county.org/PRMD/gp2020/index.htm</u> (Accessed October 29, 2014).
- Sonoma County, 2014. Sonoma County Code Zoning Regulations, Chapter 26.
- Sonoma County Permit and Resource Management Department. 2013. Sonoma County Active Map website. Available online at: <u>http://www.sonoma-county.org/prmd/activemap/</u>
- Sonoma County Permit and Resource Management Department, 2006. Sonoma County General Plan 2020, General Plan Update, Draft Environmental Impact Report. January.
- Sonoma County Permit and Resource Management Department, 2016. Figure 8.11, Landslide Hazard Areas, Sonoma County Hazard Mitigation Plan. 15 July. Available online at: <u>http://www.sonoma-</u>

<u>county.org/prmd/docs/hazard-mitigation-update/figures/Landslide-Hazard-Areas.pdf</u> (Accessed Ocotber 31, 2017).

- Sonoma County Sheriff's Office, 2014. Sonoma County Sheriff's Office website: <u>http://www.sonomasheriff.org/about_overview.php</u> (Accessed November 5, 2014)
- State Water Resources Control Board, 2014. Geotracker website. Available online at: <u>http://geotracker.waterboards.ca.gov/</u> (Accessed October 30, 2014)
- United States Department of Agriculture, Forest Service and Soil Conservation Service, 1972. Soil Survey, Sonoma County, California. May. Available online at: <u>http://www.nrcs.usda.gov/Internet/FSE_MANUSCRIPTS/california/sonomaCA1972/sonomaCA 1972.pdf</u> (Accessed October 30, 2014)

This page intentionally left blank.

APPENDIX A SUMMARY ACTION OF ENVIRONMENTAL REVIEW COMMITTEE

On January 6, 2015, the Draft IS/MND was presented to the Sonoma County Environmental Review Committee (ERC) for their review and comment. The ERC comments were addressed in the Draft IS/MND prior to its release for public review. Their comments are attached here for reference.

This page intentionally left blank.

Summary Action of the Environmental Review Committee

January 6, 2015

Item No. 1:			
Time:	9:00 A.M.	File:	Park facility renovation
Applicant:	Regional Parks	Staff:	Scott Wilkinson
Env. Doc.:	Mitigated Negative Declaration		
Proposal:	Renovation of the Hudeman Slough bo elements include: demolition of existing replacement with new boat ramp, dock configuration. New project elements in tanks, a new ADA pathway from parkin with 5 walk-in tent sites with six new pa trailer site.	boat ramp, docl and parking are clude: a restroor g area to restroo	k and parking lot and as in essentially the same n with pump out storage m, a small campground area
Location: APN: Zoning:	28020 Skaggs Island Road 128-491-042 LEA, B6 100Z w/ Biotic Resource Over	lay (BR-F2)	Sup. Dist: 1

Parks Planner Wilkinson gave a Power Point presentation, which is incorporated herein by reference. He noted that the existing facility was constructed in 1962. The facility has adequate room to park 20 currently, but is not striped. The State currently owns the land, and Regional Parks leases it for this facility. There were 5,400 visitors to this facility during 2014. There is a 24 foot length limit for boats. Staff is proposing to replace failing sections of asphalt paving in the entry drive, narrowing it to a 16 foot width, one-way. The ramp, gangway, pier will be removed and replaced in-kind; low freeboard doc (for kayaks). 1,200 square feet of invasive pepper weed would be removed and replaced with brackish marsh vegetation. A vegetated swale is proposed to mitigate for the loss of an estimated 75 square feet of brackish marsh vegetation. Grading will be limited to that needed to meet accessibility requirements. There will be 5 new walk-in, primitive campsites; campsites 1 & 2 will be ADA accessible. Other sites will have an earthen path. There may also be a camp host site, due to ongoing vandalism at this remote location. Accessible bathrooms will be added. The site is along the Bay Trail.

Questions from Commissioners:

Commissioner Rosas noted that just because the project site is not mapped by FEMA does not mean that it is not within a flood area. It is entirely within a flood area; the Base Flood Elevation here is likely 9 feet or greater. The discussion in the Mitigated Negative Declaration should be revised to reflect this. Also – MND's Hydrology (IX) items g-i should be revised to not be "no impact" since this project is within an unmapped flood zone.

Commissioner Riley agreed with Commissioner Rosas with regard to the flooding discussion. She asked how long the project would take to complete? Staff answered that it would be 45 – 60 days. Commissioner Riley asked if there would be water quality impacts from the spot-spraying of the invasive species? Staff indicated that they did not yet have that answer & Commissioner Riley indicated that a sentence should be added to the Mitigated Negative Declaration to address that potential. She asked about the vegetated swale; had the agencies signed off on that as adequate mitigation for loss of the brackish march vegetation? Staff indicated that they did not believe so. Commissioner Riley indicated that the agencies would need to agree.

Chair Simson noted that on page 70 under Transportation, the checkboxes did not match the discussion. Two of them were checked to indicate that mitigation was needed, but the discussion indicated that they were less than significant. This should be corrected.

Public Hearing Opened: 9:27 am

Speakers: No speakers

Public Hearing Closed: 9:27 am

Commission Discussion: No further discussion.

Action:	The Environmental Review Committee reviewed the subject application and makes the following determination:
	Commissioner Rosas moved to approve the Mitigated Negative Declaration with modifications as discussed. Motion was seconded by Commissioner Riley and passed with a 5-0-0 vote.
 	An Expanded Initial Study is required. An Environmental Impact Report is required. An Environmental Reconnaissance is required. A supplement/Addendum to existing EIR is required. A Mitigated Negative Declaration is recommended.

Notes:

Mitch Si	mpson: Aye		Gail Davis: Aye	Jane Riley: Aye
Becky V	erMeer: Aye		Alex Rosas: Aye	
Ayes: 5	Noes:	0	Absent: 0	Abstain: 0

APPENDIX B MITIGATION MONITORING AND REPORTING PROGRAM

This page intentionally left blank.

MITIGATION MONITORING AND REPORTING PROGRAM

This Mitigation and Monitoring Reporting Program (MMRP) has been formulated based upon the findings of the Initial Study/Mitigated Negative Declaration (IS/MND) prepared for the proposed Hudeman Slough Boat Launch Improvement Project (proposed project). The purpose of the MMRP is to ensure the implementation of mitigation measures identified as part of the environmental review for the project. The MMRP includes the following information:

- A list of mitigation measures;
- The party responsible for implementing the mitigation measure;
- The timing for implementation of the mitigation measure;
- The agency/city department responsible for monitoring the implementation; and
- The monitoring action and frequency.

If the IS/MND is adopted, and if the County approved the project, including the mitigation measures as conditions of approval, then Sonoma County Regional Parks (SCRP) must adopt this MMRP, or an equally effective program.

Table 1: Mitigation Monitoring and Reporting Program

Mitigation Measures	Implementation Actions	Monitoring/ Reporting Responsibility	Timing Requirements	Verification By/Date
I. AESTHETICS	•	• • •	<u> </u>	
There are no significant impacts related to aesthetics.				
II. AGRICULTURAL RESOURCES				
There are no significant impacts related to agricultural resources.				
III. AIR QUALITY				
 Mitigation Measure AIR-1: Consistent with guidance from the Bay Area Air Quality Management District, the following controls shall be implemented at the construction site to control construction emissions: All exposed surfaces (e.g., parking areas, staging areas, soil piles, graded areas, and unpaved access roads) shall be watered to control dust and other particulate pollutants as needed to control construction emissions. All haul trucks transporting soil, sand, or other loose material off-site shall be covered. All visible mud or dirt track-out onto adjacent public roads shall be removed using wet power vacuum street sweepers at least once per day. The use of dry power sweeping shall be prohibited. All vehicle speeds on unpaved roads shall be limited to 15 mph. All roadways, driveways, and sidewalks to be paved shall be completed as soon as possible. Idling times shall be minimized either by shutting equipment off when not in use or reducing the maximum idling time. All construction equipment shall be maintained and properly tuned in accordance with manufacturer's specifications. All equipment shall be checked by a certified mechanic and determined to be running in proper condition prior to operation. The contractor shall post a publicly visible sign with the telephone number and person to contact regarding dust complaints. This person shall respond and take corrective action within 48 hours. The SCRP phone number shall also be visible to ensure compliance with applicable regulations. 	 Include measure as Condition of Approval. Implementation actions are outlined in the mitigation measure. 	 SCRP is responsible for incorporating measure into contract specifications and for ensuring compliance during construction. The Project Contractor is responsible for implementing this measure. 	During construction activities.	

Mitigation Measures IV. BIOLOGICAL RESOURCES Mitigation Measure BIO-1: Demolition and construction	Implementation Actions	Monitoring/ Reporting Responsibility	Timing Requirements	
IV. BIOLOGICAL RESOURCES	Implementation Actions	Responsionity		Verification By/Date
			Thing Requirements	Verification Dy/Date
 (including construction outboard of the levee [in the slough] for the boat ramp and dock and inboard of the levee for the campground, parking lot, and restroom) shall be timed to avoid the nesting period of the California clapper rail that extends from February 1 through the end of August. Construction between September 1 and January 31would prevent disruption of the breeding of California clapper rails and California black rails. Construction within the slough shall not be conducted between December 1 and May 31 to avoid impacts to juvenile salmon and steelhead (LTMS 2014). Avoiding work during these times would largely protect Delta smelt, longfin smelt, and Sacramento splittail. Vegetation clearing and installation of the piles and dewatering for boat ramp construction shall only occur between September 1 and November 30 to avoid impacts to special-status fish (impacts could occur for construction beginning December 1). Once the construction area for the boat ramp has been dewatered, construction continue on the boat ramp because effects to special-status fish would not occur. Construction would cease on 	Condition of Approval.	SCRP is responsible for incorporating measure into contract specifications and for ensuring compliance during construction.	Review of construction schedule and confirmation by biologic monitor prior to start of construction.	
 Special-status fish would not occur. Construction would cease on January 31 for the nesting of California clapper rails. Mitigation Measure BIO-2: A biologist familiar with the natural history and identification of salt marsh harvest mice, Suisun shrews, California clapper rails, and California black rails shall conduct a preconstruction survey immediately prior to the clearing of vegetation beside the boat ramp. The biologist shall also monitor vegetation removal activities. Vegetation shall be removed by cutting the above ground stems. Excavation solely to remove vegetation would not be necessary; vegetation removal would only occur as needed to facilitate construction of the boat ramp. If any special-status animals are observed during the preconstruction survey or monitoring of vegetation removal, vegetation clearing activities shall cease and the biologist shall watch the animal(s) until they leave the work area. Vegetation clearing can continue once the animals have safely left the work area and are out of harm's way. A construction fence shall be installed to prevent any salt marsh harvest mice and Suisun shrews from entering the work area. The bottom of the fence shall be buried to prevent passage beneath the fence. The biologist shall monitor the installation of the construction fence. 	 Condition of Approval. Incorporate measure as part of construction specifications. 	 SCRP is responsible for incorporating measure into contract specifications, and for ensuring compliance during construction. A qualified biologist is responsible for conducting surveys, monitoring vegetation removal, overseeing fence installation, and monitoring during construction. SCRP is responsible for 	 Verification of awareness training prior to construction. Review of preconstruction survey prior to construction. Periodic monitoring throughout the construction period. 	

Mitigation Maggures	Implementation Actions	Monitoring/ Reporting Responsibility	Timing Requirements	Verification By/Date
Mitigation Measures shall monitor construction activities associated with demolition of the boat launch and dock, installation of the piles, construction of the new boat launch and dock, and installation/maintenance of the construction fence. Monitoring shall occur on a daily basis but need not entail the entire day.	 Condition of Approval. Implementation actions are outlined in the mitigation measure. Incorporate measure as part of construction specifications. 	 incorporating measure into contract specifications, and for ensuring compliance during construction. A qualified professional biologist is responsible for daily monitoring during specified construction activities. 	specified construction activities.	Vernication By/Date
Mitigation Measure BIO-4: All construction personnel shall receive environmental training regarding the sensitive nature of the special-status species in the project area. This training will include a description of the species, comparison of the species to other similar species, life history, and a description of all project measures in place to protect the species. Crews shall also be informed to stop all work and notify their supervisor or the monitoring biologist if special-status species are observed within the project site.	 Include measure as Condition of Approval. Implementation actions are outlined in the mitigation measure. 	 SCRP is responsible for incorporating measure into contract specifications, and for ensuring compliance during construction. A qualified professional biologist is responsible for conducting training sessions. The Project Contractor is responsible for ensuring work is stopped if species are observed within the project site. 	Review and verification prior to construction.	
Mitigation Measure BIO-5: Treated wood shall not be used for new dock pilings to prevent potentially toxic materials from leaching into the mud and water. The two guide piles will be made of pre-cast concrete, which is not expected to leach any toxic substances and is expected to have a longer useful life than wooden pilings, which would be subject to both physical and biological degradation over time.	 Include measure as Condition of Approval. Incorporate measure as part of construction specifications. 	 SCRP is responsible for incorporating measure into contract specifications and for ensuring compliance during construction. The Project Contractor is responsible for implementing this measure 	During construction activities.	
Mitigation Measure BIO-6: If logistically feasible, a vibratory hammer shall be used to install the pilings to avoid unnecessary elevated noise levels in the project area.	 Include measure as Condition of Approval. Incorporate measure as part of construction 	SCRP is responsible for incorporating measure into contract specifications and for ensuring compliance	During construction activities.	

		Monitoring/ Reporting		
Mitigation Measures	Implementation Actions specifications.	Responsibility during construction. The Project Contractor is responsible for implementing this measure.	Timing Requirements	Verification By/Date
Mitigation Measure BIO-7: Dredging and demolition of the boat ramp and associated dock shall be conducted at low tide to minimize project-related increases in turbidity.	 Include measure as Condition of Approval. Incorporate measure as part of construction specifications. 	 SCRP is responsible for incorporating measure into contract specifications and for ensuring compliance during construction. The Project Contractor is responsible for implementing this measure. 	During construction activities.	
Mitigation Measure BIO-8: To replace the loss of approximately 72 square feet of brackish marsh habitat for special-status species, perennial pepperweed (approximately 1,147 square feet) shall be removed from the project site. This removal may entail repeated application of an EPA-approved herbicide according to the manufacturer's specifications to avoid water quality and other impacts. In addition a "spot-spray" technique will be used to minimize drift to adjacent non-targeted species. The removal shall be monitored for 5 years to ensure adequate control of the pepperweed. If the native brackish marsh species are not reestablishing after one year, selected brackish marsh species shall either be planted or seeded into the area where perennial pepperweed was removed. Plugs may be harvested from adjacent areas of brackish marsh for the planting.	 Include measure as Condition of Approval. Implementation actions are outlined in the mitigation measure. Incorporate measure as part of construction specifications. 	 SCRP is responsible for incorporating measure into contract specifications and for ensuring compliance during construction. The Project Contractor is responsible for implementing this measure. 	Following construction activities.	
<u>Mitigation Measure BIO-9</u> : A temporary construction fence shall be installed around the seasonal pond during construction. Such fencing shall be positioned to prevent the entry of construction vehicles and the dumping of any debris or parking of any equipment on the seasonal pond. Implementation of this measure will protect both the saline clover and dwarf downingia (if they are present) from any potential impacts.	 Include measure as Condition of Approval. Incorporate measure as part of construction specifications. 	 SCRP is responsible for incorporating measure into contract specifications and for ensuring compliance during construction. A qualified professional biologist is responsible for overseeing the installation around the seasonal pond, and conducting periodic monitoring during 	Review and verification prior to and throughout construction activities.	

Mitigation Measures Mitigation Measure BIO-10: SCRP shall remove non-native invasive species from areas disturbed by construction for 5 years. Invasive weed removal shall be conducted prior to seed set to minimize the spread of invasive weed seeds throughout the project	Implementation Actions • Include measure as Condition of Approval. • Incorporate measure as	Monitoring/ Reporting Responsibilityconstruction.• The Project Contractor is responsible for implementing this measure.SCRP is responsible for implementing this measure.	Timing Requirements Following construction activities.	Verification By/Date
site. Removal shall be by hand, herbicide or mechanical treatments. Mitigation Measure BIO-11: If hay bale installation is necessary for erosion-control in the project area, only certified weed-free hay bales shall be used.	 part of construction specifications. Include measure as Condition of Approval. Incorporate measure as part of construction specifications. 	 SCRP is responsible for incorporating measure into contract specifications and for ensuring compliance during construction. The Project Contractor is responsible for implementing this measure. 	During construction activities	
V. CULTURAL RESOURCES <u>Mitigation Measure CULT-1</u> : A qualified professional archaeologist shall monitor ground disturbing construction associated with work in native soils. The monitoring shall continue until work in native soils is complete or the monitoring archaeologist, based on field observations, is satisfied that there is no likelihood of encountering intact archaeological deposits. If prehistoric or historic-period archaeological deposits are identified during the monitoring, or during construction in portions of the project site <i>not</i> being monitored, project-related impacts to such resources shall be avoided, if feasible. An attempt at impact avoidance shall be undertaken in consultation with the monitoring archaeologist, or an archaeologist shall be retained to provide recommendations if the discovery is made in the non-monitored portions of the project site. If avoidance is not feasible, the deposits shall be evaluated for their CRHR eligibility. If the deposits are not eligible, a determination shall be made as to whether they qualify as a "unique archaeological resource" under requirements and definitions of <i>CEQA Guidelines</i> §15064.5 (c) and PRC §21083.2. If the evaluation determines that the deposit is neither a historical	 Include measure as Condition of Approval. Incorporate measure as part of construction specifications. 	 SCRP is responsible for incorporating measure into contract specifications and for ensuring compliance during construction. A qualified archaeologist is responsible for monitoring during construction activities. The Project Contractor is responsible for coordinating and cooperating with the project archaeologist during monitoring, worker training, and any stop-work orders if 	Prior to and during construction activities.	

Mitigation Measures	Implementation Actions	Monitoring/ Reporting Responsibility	Timing Requirements	Verification Bv/Date
nor unique archaeological resource, the avoidance of potential impacts to the deposit is not necessary. If the deposit is eligible, impacts to the resource shall be mitigated. Mitigation may consist of excavating the archaeological deposit in accordance with a data recovery plan (see <i>CEQA Guidelines</i> §15126.4(b)(3)(C)) developed in consultation with descendant community representatives; recording the resource; preparing a report of findings; and accessioning recovered archaeological materials at an appropriate curation facility. Public educational outreach may also be appropriate. Upon completion of the evaluation and, if necessary, mitigation, the archaeologist shall prepare a draft report to document the methods and results of the investigation(s). The draft report shall be submitted to the SCRP, the descendant community involved in the investigation(s), and the Northwest Information		resources are discovered.		
Center. Mitigation Measure CULT-2: Should paleontological resources be encountered during project subsurface construction activities, all ground-disturbing activities within 25 feet shall be redirected and a qualified paleontologist contacted to assess the situation, consult with SCRP representatives, and make recommendations for the treatment of the discovery. If the find is determined to be significant, and project activities cannot avoid impacting the resource, the impact to the resource shall be mitigated in accordance with the recommendations of the consulting paleontologist. Mitigation may include monitoring, recording the fossil locality, data recovery and analysis, a final report, and accessioning the fossil material and technical report to a paleontological repository. Public educational outreach may also be appropriate. Upon completion of the assessment, a report documenting methods, findings, and recommendations of the investigation shall be prepared and submitted to the SCRP, and, if paleontological materials are recovered, a paleontological repository, such as the University of California Museum of Paleontology.	 Include measure as Condition of Approval. Implementation actions are outlined in the mitigation measure. 	 SCRP is responsible for incorporating measure into contract specifications and for ensuring compliance during construction. A qualified paleontologist is responsible for evaluating any resources found inadvertently during construction; and identifying appropriate mitigation measures. The Project Contractor is responsible for coordinating and cooperating with the paleontologist and during any stop-work orders if resources are discovered. 	During construction activities.	
Mitigation Measure CULT-3: If human remains are encountered during project construction, work within 25 feet of the discovery shall be redirected and the Sonoma County Coroner notified immediately. At the same time, the archaeologist who served as	 Include measure as Condition of Approval. Implementation 	SCRP is responsible for incorporating measure into contract specifications and for ensuring compliance	During construction activities.	

		Monitoring/ Reporting		
Mitigation Measures	Implementation Actions	Responsibility	Timing Requirements	Verification By/Date
monitor or consulting archaeologist shall be contacted to assess the	actions are outlined in	during construction.		,
situation, in consultation with the descendant community also	the mitigation	5		
involved with the pre-construction testing, as well as the Coroner's	measure.			
representative. Project personnel shall not collect or move any				
human remains and associated materials. If the human remains are				
of Native American origin, the Coroner shall notify the Native				
American Heritage Commission within 24 hours of this				
identification. The Native American Heritage Commission will				
identify a Most Likely Descendant (MLD), which will likely be the				
representative of the descendant community already involved, to				
inspect the site and provide recommendations for the proper				
treatment of the remains and associated grave goods. Upon				
completion of the assessment, the archaeologist shall prepare a				
report documenting the investigation's methods and results, and				
provide recommendations for the treatment of the human remains				
and any associated cultural materials, as appropriate and in				
coordination with the recommendations of the MLD. The draft				
report shall be submitted to the SCRP, the descendant community				
involved in the treatment of the resources, and the Northwest Information Center.				
VI. GEOLOGY AND SOILS				
There are no significant impacts related to geology and soils.				
VII. GREENHOUSE GAS EMISSIONS				
There are no significant impacts related to greenhouse gas				
emissions.				
VIII. HAZARDS				
There are no significant impacts related to hazards.				
IX. HYDROLOGY AND WATER QUALITY				
There are no significant impacts related to hydrology and water				
quality.				
X. LAND USE AND PLANNING				
There are no significant impacts related to land use and planning.				
XI. MINERAL RESOURCES				
There are no significant impacts related to mineral resources.				
There are no significant impacts related to mineral resources. XII. NOISE				
There are no significant impacts related to noise.				
XIII. POPULATION AND HOUSING				
There are no significant impacts related to population and housing.				
XIV. PUBLIC SERVICES				
There are no significant impacts related to public services.				
XV. RECREATION				
		1		

Mitigation Measures	Implementation Actions	Monitoring/ Reporting Responsibility	Timing Requirements	Verification By/Date
There are no significant impacts related to recreation.				
XVI. TRANSPORATION/TRAFFIC				
There are no significant impacts related to transportation/traffic.				
XVII. UTILITIES AND SERVICE SYSTEMS				
There are no significant impacts related to utilities and service				
systems.				

This page intentionally left blank.

APPENDIX C RESPONSE TO COMMENTS

This page intentionally left blank.

RESPONSES TO COMMENTS

In accordance with CEQA Guidelines Section 15073, the Initial Study/Draft Mitigated Negative Declaration was circulated for public review for 30 days beginning on February 17, 2015 and ending on March 18, 2015. Six comment letters and four phone calls were received by Sonoma County Regional Parks (SCRP) during this comment and review period. Persons or agencies that provided written comments included the following:

- A. Mr. Scott Morgan, State Clearinghouse;
- B. Mr. Scott Wilson, California Department of Fish and Wildlife;
- C. Ms. Ann Buell, California State Coastal Conservancy;
- D. Mr. David Kenyon, Attorney at Law/Local Resident;
- E. Summary Table of Comments received via e-mail and/or phone:
 - Ms. Darlene Lafler, Local Resident;
 - Mr. Tom Brown, Local Resident;
 - Mark Shealor, Local Resident:
 - Mr. Rory Pool, Local Resident; and
 - Mr. Ron Mezzetta, Local Resident.

Copies of these comment letters and a summary table of comments received over the phone are provided in this appendix and responses to the substantive issues raised by the commenters are provided on the page following the letters. When cross-referenced in the text, the comment is referred to as Letter-# where the letter refers to the commenter, and the number following the hyphen refers to the comment number within that letter. For example, comment B-1 refers to the first comment within the letter submitted by the California Department of Fish and Wildlife.



STATE OF CALIFORNIA GOVERNOR'S OFFICE *of* PLANNING AND RESEARCH STATE CLEARINGHOUSE AND PLANNING UNIT



EDMUND G. BROWN JR. GOVERNOR March 19, 2015

> Scott Wilkinson Sonoma County Regional Park Dept. 2300 Administration Drive, Suite 120A Santa Rosa, CA 95403

Subject: Hudeman Slough Boat Launch Improvement Project SCH#: 2015022061

Dear Scott Wilkinson:

The State Clearinghouse submitted the above named Mitigated Negative Declaration to selected state agencies for review. On the enclosed Document Details Report please note that the Clearinghouse has listed the state agencies that reviewed your document. The review period closed on March 18, 2015, and the comments from the responding agency (ies) is (are) enclosed. If this comment package is not in order, please notify the State Clearinghouse immediately. Please refer to the project's ten-digit State Clearinghouse number in future correspondence so that we may respond promptly.

Please note that Section 21104(c) of the California Public Resources Code states that:

"A responsible or other public agency shall only make substantive comments regarding those activities involved in a project which are within an area of expertise of the agency or which are required to be carried out or approved by the agency. Those comments shall be supported by specific documentation."

These comments are forwarded for use in preparing your final environmental document. Should you need more information or clarification of the enclosed comments, we recommend that you contact the commenting agency directly.

This letter acknowledges that you have complied with the State Clearinghouse review requirements for draft environmental documents, pursuant to the California Environmental Quality Act. Please contact the State Clearinghouse at (916) 445-0613 if you have any questions regarding the environmental review process.

Sincerely magan

Scott Morgan Director, State Clearinghouse

Enclosures cc: Resources Agency

> 1400 10th Street P.O. Box 3044 Sacramento, California 95812-3044 (916) 445-0613 FAX (916) 323-3018 www.opr.ca.gov

Document Details Report State Clearinghouse Data Base

SCH# Project Title Lead Agency	Hudeman Slough Boat Launch Improvement Project						
Туре	MND Mitigated Negative Declaration						
Description	Sonoma County Regional Parks proposes to upgrade the existing boat launch facility on Hudeman Slough. The project would involve demolition and reconstruction of the existing facility, and other improvements, including: a reconstructed boat launching ramp; a reconstructed boarding dock; a new low freeboard dock for launching kayaks and other small craft; a repaved and expanded parking lot; a restroom facility; a camping area with park host site; and an Americans with Disabilities Act accessible path between the campsite, parking lot, restroom facility, and the launching ramp.						
Lead Agenc	ey Contact						
Name	Scott Wilkinson						
Agency	Sonoma County Regional Park Dept.						
Phone	707 565 2734 Fax						
email							
Address	2300 Administration Drive, Suite 120A Santa Rosa State CA Zip 95403						
City							
Project Loca	ation						
County	Sonoma						
City	Sonoma						
Region							
Lat / Long	Demal Deed and Skagge Jaland Bood						
Cross Streets Parcel No.	Ramal Road and Skaggs Island Road 128-491-9						
Township	Range Section Base						
	· · · · · · · · · · · · · · · · · · ·						
Proximity to							
Highways Airports	Hwy 12 No						
Railways	No						
Waterways	No Hudeman Slough, various other sloughs, Napa River						
Schools	No						
Land Use	Land Extensive Agriculture District, 1 dwelling unit per 100 acres (LEA B6 100Z) with Biotic Resource						
	Overlay (BRF2)						
Project Issues	Aesthetic/Visual; Agricultural Land; Air Quality; Archaeologic-Historic; Biological Resources; Flood Plain/Flooding; Geologic/Seismic; Noise; Population/Housing Balance; Toxic/Hazardous; Traffic/Circulation; Vegetation; Water Quality; Wetland/Riparian; Landuse						
Reviewing Agencies	Resources Agency; Department of Boating and Waterways; California Coastal Commission; Department of Fish and Wildlife, Region 3; Department of Parks and Recreation; Department of Water Resources; California Highway Patrol; Caltrans, District 4; Air Resources Board; Regional Water Quality Control Board, Region 1; Native American Heritage Commission						
Date Received	02/17/2015 Start of Review 02/17/2015 End of Review 03/18/2015						

Note: Blanks in data fields result from insufficient information provided by lead agency.

Responses to Letter A State Clearinghouse Scott Wilkinson, Director

A-1: This comment acknowledges the State Clearinghouse's receipt of the Mitigated Negative Declaration for the proposed project. The comment does not address the adequacy of the CEQA document or suggest changes to the document itself. No further response is necessary.



State of California – The Natural Resources Agency DEPARTMENT OF FISH AND WILDLIFE Bay Delta Region 7329 Silverado Trail Napa, CA 94558 (707) 944-5500 E www.wildlife.ca.gov



March 6, 2015

Mr. Scott Wilkinson Sonoma County Regional Parks Department 2300 Administration Drive, Suite 120A Santa Rosa, CA 95403

RECEIVED	1
MAR 1 1 2015	
STATE CLEARING HOUSE	

Dear Mr. Wilkinson:

Subject: Hudeman Slough Boat Launch Improvement Project, Mitigated Negative Declaration, SCH #2015022061, Sonoma County

The California Department of Fish and Wildlife (CDFW) has reviewed the documents provided for the subject project, and we have the following comments.

For any activity that will divert or obstruct the natural flow, or change the bed, channel, or bank (which may include associated riparian resources) of a river or stream, or use material from a streambed, CDFW may require a Lake and Streambed Alteration Agreement (LSAA), pursuant to Section 1600 et seq. of the Fish and Game Code, with the applicant. Issuance of an LSAA is subject to the California Environmental Quality Act (CEQA). CDFW, as a responsible agency under CEQA, will consider the CEQA document for the project. The CEQA document should fully identify the potential impacts to the stream or riparian resources and provide adequate avoidance, mitigation, monitoring and reporting commitments for completion of the agreement. To obtain information about the LSAA notification process, please access our website at http://www.dfg.ca.gov/habcon/1600/; or to request a notification package, contact CDFW's Bay Delta Regional Office at (707) 944-5500.

If you have any questions, please contact Mr. Adam McKannay, Environmental Scientist, at (707) 944-5534; or Mr. Craig Weightman, Environmental Program Manager, at (707) 944-5577.

Sincerely,

st UUL

Scott Wilson **Regional Manager** Bay Delta Region

cc: State Clearinghouse

Conserving California's Wildlife Since 1870

Responses to Letter B California Department of Fish and Wildlife Scott Wilson, Regional Manager, Bay Delta Region

B-1: The comment that a Notification to CDFW for a Lake and Streambed Alteration Agreement (LSAA) would be required for any activity that will divert or obstruct the natural flow, or change the bed, channel or bank of a river or stream or use material from a streambed is acknowledged. The Hudeman Slough Boat Launch Improvement Project IS/MND would be the associated CEQA document for the Lake and Streambed Alteration Agreement. SCRP will coordinate with CDFW to determine whether an LSAA would be required through the permitting process.





March 17, 2015

Scott Wilkinson Park Planner II Sonoma County Regional Parks 2300 County Center Drive, Suite 120A Santa Rosa, CA 95403

Re: Mitigated Negative Declaration for Hudeman Slough Boat Launch Improvement Project

Dear Mr. Wilkinson:

Thank you for the opportunity to comment on the Mitigated Negative Declaration for the Hudeman Slough Boat Launch Improvement Project. I am pleased to see that plans for the enhancement of this site have progressed to the point of CEQA review. Hudeman Slough is one of the most unique sites among more than 100 potential or designated trailheads of the San Francisco Bay Area Water Trail program: it is on a slough in a remote, rural environment, and brings both camping and fully accessible facilities to nonmotorized small boat users.

The transfer platform on the low-float dock and other features designed to assist non-motorized small boat users getting into and out of kayaks will make launching and landing accessible to all site users. Further, the presence of a campground host increases safety and security for everyone, and the availability of restrooms will help protect the environment. Additional information about accessibility of launch sites for persons with disabilities can be found in the *San Francisco Bay Area Water Trail Accessibility Plan* at http://sfbaywatertrail.org/announcements/.

I have several recommendations to offer. If, in the future, there is water available to site users, it would be desirable to have a boat/equipment rinsing station so that any invasive species picked up in the vicinity could be rinsed off before the boat or paddle equipment is moved to a new location. I also recommend that the site be proposed for designation into the Water Trail once construction is complete and a camp host is in place. The Water Trail program provides an educational sign and brochure that inform the public about safety issues and responsible boating near wildlife and sensitive habitat, including buffer distances from sensitive/listed species and a directive to not land in marshes or on levees. Brochures could be provided by the Water Trail program and managed by the camp host.

Thank you for your consideration.

Sincerely,

aun C. Bull

Ann C. Buell Project Manager Ann.Buell@scc.ca.gov

> 1330 Broadway, 13th Floor Oakland, California 94612-2530 510•286•1015 *Fax*: 510•286•0470

California State Coastal Conservancy

Responses to Letter C California Coastal Conservancy Ann Buell, Project Manager

C-1: The comment expresses support for the proposed project, specifically construction of features to assist non-motorized small boat users, increased safety and security and the availability of restroom facilities. The comment also provides recommendations for future improvements, including a boat/equipment rinsing station and designation as part of the San Francisco Bay Area Water Trail. Comments in opposition to or in favor of, or expressing an opinion about, the proposed project do not pertain to the adequacy of the Draft IS/MND. These comments relate to the merits of the proposed project and not to the environmental impacts and mitigation measures identified in the Draft IS/MND. SCRP is only required to consider comments received on the adequacy of the CEQA document, not design-related issues. Public opinion will be considered by SCRP in the decision of whether to approve the proposed project. No further response is required.

Dear Mr. Wilkinson:

I am a duck hunter and use the Hudeman Slough boat ramp about 20 times per year. I greatly appreciated the county's maintenance of this facility and the timely clearing of the mud from the ramp just prior to each duck season opener. Without this access, much of the marsh would be out of reach for many duck hunters.

I am concerned that the improvements that you contemplate for this facility may limit the access of the hunters or make it more difficult due to the non-hunters using the facilities. Improvements were made at the Blackpoint access to the Petaluma River that have made it far less accessible to the majority while improving it for those with disabilities. One of the boat docks was removed, and the ramp narrowed to one lane to make the ADA improvements. Finally, a wheel chair accessible path was made through the ramp that changed the ramp such that all boaters need to stop and lift their motor part way up the ramp to keep it from dragging. So, the access was made to be only one at a time while it used to allow two boats and trailers at a time, and then, was slowed by the need to stop and lift boat motors halfway up the ramp. Overall, the facility became far slower to use and slightly more dangerous due to changing the ability to see down the ramp due to the new wheel chair lane crossing the ramp.

I am also concerned that, in putting non-hunters in close proximity to the hunters exiting the marsh, there may be conflicts. Not dangerous conflicts, but philosophical differences about hunting from those who do not approve. Having an area like the Hudeman access where pretty much the only ones using the spot are hunters has worked well. By introducing more kayakers and campers, I can see where hunter's use may eventually be dissallowed. I hope that you can, in your design, work to avoid this eventual result by separating the various types of users so that we hunters do not offend the sensitivities of the non-hunters.

The RC airstrip next to the boat ramp also could be affected by campers complaining about the noise generated by that use. It does not seem that this is a good spot for camping with noisy boats and RC aircraft already in use there.

Thank you for your consideration.

David G. Kenyon Attorney at Law 7200 Redwood Blvd., Suite 404 Novato, CA 94945

tel (415) 892-1868 fax (415) 892-1716 cell (415) 652-3497 Hello Mr. Kenyon,

Thank you for your interest in the project. The improvements planned would actually increase the width of the ramp. The accessible route is directly across the drive aisle from the bathroom and down the float dock, and we don't think that this will cause any conflict with launching or pulling out boats. The added width should make it a bit easier to maneuver trailers into position.

I can appreciate your concerns about the compatibility of hunting with those interested in more passive recreational boating and wildlife observation. There are however, no plans to preclude hunting from the area, and I imagine the boat launch will continue to be used predominately by hunters and fisherman. It will be on hunters and nonhunters alike to be respectful and conduct themselves so as not to offend. Understanding the seasonality of the hunts I think is an important aspect of the multi-use concept too.

The site has been identified on the SF Bay Water Trail Plan, and thus the interest in enhancing access for more users including recreational paddlers. Providing camping spots is another aspect of the Bay Trail to support multi-day paddling trips around the Bay.

Thanks again for your comments I have added them to the file.

Sincerely,

Scott Wilkinson Park Planner II Sonoma County Regional Parks Department 2300 County Center Drive, Ste120A Santa Rosa, California 95403

Responses to Letter D David G. Kenyon, Attorney at Law/Local Resident

- D-1: The comment expresses appreciation for the County's continued maintenance of the Hudeman Boat Launch. This comment relates to the merits of the proposed project and not to the environmental impacts and mitigation measures identified in the Draft IS/MND. No further response is required.
- D-2: The comment raises concerns that proposed improvements would limit access for hunters. Proposed improvements would increase the width of the launch ramp, allowing for greater trailer maneuverability on the ramp. This comment relates to the merits of the proposed project and not to the environmental impacts and mitigation measures identified in the Draft IS/MND. No further response is required.
- D-3: The comment raises a concern about increased conflicts between hunters and non-hunters caused by increased use of the project area by kayakers and campers, as well as conflicts between users of the RC airstrip and camping. As stated in their response, SCRP has no plans to preclude hunting from the area and expects the boat launch to continue to be used primarily by hunters and fishermen. All users will be required to comply with County rules governing the project site and to be respectful of one another. Proposed improvements are consistent with the San Francisco Bay Water Trail Plan. Again, this comment relates to the merits of the proposed project, not on the adequacy of the Draft IS/MND. No further response is required.

Letter E Summary of Comments Received by E-mail and/or Phone

Comment #	Summary of Comment(s)	Contact		e	ph
E-1	Supportive	Darlene Lafler	<u>6951 Sharpe Rd.</u> <u>Calistoga, CA</u> (707) 942-2148		X
E-2	Supportive with the described mitigation. Uses it to launch canoe	Tom Brown	katchat@sonic.net (707)776-0940		X
E-3	Need to call him back wants to talk, seems positive	Mark Shealor	(925) 766-9087 342shoe@gmail.com		X
E-4	Uses ramp quite a bit during duck season.		, , , , , , , , , , , , , , , , , , ,		
E-5	Wonderful project. If there is a meeting let me know				
E-6	CWA (California Water Fowl Assoc.) or Ducks Unlimited may help with funding? Black Point went from two lanes to one lane				
E-7	He personally has water dredged this out twice a year at low tide. (minus tide with a trash pump to pull water and high power wash it back into the slough) Do this more regularly. The back hoe process needs to happen at a minus tide. Oct. – Jan. is Duck season so avoid this with construction.				
E-8	As a kayaker who has used the current ramp many times, I am pleased to hear about the proposed improvements.	Rory Pool	debnrory@sbcglobal.net	X	
E-9	We fully support the proposed upgraded boat ramp. I have always felt that the county could have simply gone out with a truck and high pressure hose, such as a fire truck, and could have periodically hosed the sediment off of the existing ramp, and it would have been good the way it is. I'm looking forward to a maintained facility.	Ron Mezzetta	<u>msproperties@mezzetta.com</u>	X	

Responses to Letter E Summary Table of Comments Received by Phone

- E-1: The commenter expressed support for the proposed project. Comments in opposition to or in favor of, or expressing an opinion about, the proposed project do not pertain to the adequacy of the Draft IS/MND. These comments relate to the merits of the proposed project and not to the environmental impacts and mitigation measures identified in the Draft IS/MND. Public opinion will be considered by SCRP in the decision of whether to approve the proposed project. No further response is required.
- E-2: The commenter expressed support for the proposed project. Comments in opposition to or in favor of, or expressing an opinion about, the proposed project do not pertain to the adequacy of the Draft IS/MND. These comments relate to the merits of the proposed project and not to the environmental impacts and mitigation measures identified in the Draft IS/MND. Public opinion will be considered by SCRP in the decision of whether to approve the proposed project. No further response is required.
- E-3: The commenter expressed support for the proposed project. Comments in opposition to or in favor of, or expressing an opinion about, the proposed project do not pertain to the adequacy of the Draft IS/MND. These comments relate to the merits of the proposed project and not to the environmental impacts and mitigation measures identified in the Draft IS/MND. Public opinion will be considered by SCRP in the decision of whether to approve the proposed project. No further response is required.
- E-4: The commenter wondered if the California Water Fowl Association or Ducks Unlimited might help with the funding for the proposed project. This comment does not relate to the environmental impacts and mitigation measures identified in the Draft IS/MND. Therefore, no further response is required.
- E-5: This comment relates to improvements at the Blackpoint Boat Launch and does not relate to the proposed project or the Draft IS/MND. Therefore, no further response is required.
- E-6: This comment requests more regular maintenance (e.g., dredging) at the project site. With implementation of the proposed project, SCPR anticipates that more regular, routine maintenance would be performed at the project site. This comment does not relate to the environmental impacts and mitigation measures identified in the Draft IS/MND. Therefore, no further response is required.
- E-7: This comment requests that the County avoid construction during duck season (October through January). As described in Section IV, Biological Resources (pages 37-38) of the Draft IS/MND, construction work would need to occur between September 1 and January 31 to prevent disruption of the breeding of California clapper rails and California black rails. Construction within the slough would be conducted between September 1 and November 30

to avoid impacts to special-status fish species. Use of the boat launch would not be permitted during construction of upgrades to the ramp and other proposed improvements. However, such closure would be temporary. As described in Section XVI., Transportation and Traffic, as outlined in the contract specifications, traffic barricades and signage would be placed at appropriate locations adjacent to the work area prior to and during construction to alert visitors that the facility is not accessible.

- E-8: The commenter expressed support for the proposed project. Comments in opposition to or in favor of, or expressing an opinion about, the proposed project do not pertain to the adequacy of the Draft IS/MND. These comments relate to the merits of the proposed project and not to the environmental impacts and mitigation measures identified in the Draft IS/MND. Public opinion will be considered by SCRP in the decision of whether to approve the proposed project. No further response is required.
- E-9: The commenter expressed support for the proposed project. Comments in opposition to or in favor of, or expressing an opinion about, the proposed project do not pertain to the adequacy of the Draft IS/MND. These comments relate to the merits of the proposed project and not to the environmental impacts and mitigation measures identified in the Draft IS/MND. Public opinion will be considered by SCRP in the decision of whether to approve the proposed project. No further response is required.